


- REQUIREMENTS TO KEEP THEM IN GOOD WORKING CONDITION THROUGHOUT THE ENTIRE CONSTRUCTION PERIOD. UNTIL CORRECTIONS HAVE BEEN MADE. CONTRACTOR OR OWNER'S DESIGNATED REPRESENTATIVE SHALL MAINTAIN A CONTINUOUS UPDATED SWPP PLAN AND MAP ON SITE (IN A CONTAINER MARKED AS SUCH TO IDENTIFY THE PLAN)
- SEEDED IN AREAS WHERE CONSTRUCTION CEASES FOR 14 DAYS AND PERMANENT SEEDED SHOULD BE INITIATED IMMEDIATELY (WEATHER PERMITTING) AT THE COMPLETION OF GRADING IN AREAS THAT CONSTRUCTION IS COMPLETED. THE LOCAL SOIL CONSERVATION SERVICE CAN BE CONTACTED FOR ASSISTANCE.
- 5. CONTRACTOR SHALL INSTALL A STONE CONSTRUCTION EXIT (PRIOR TO CONSTRUCTION) AT THE LOCATIONS CONSTRUCTION VEHICLES LEAVE THE SITE TO PREVENT DUST AND MUD TRACKING ONTO STREETS. CONTRACTOR SHALL CLEAN ALL TRACKING MATERIALS FROM STREETS AS FREQUENTLY AS NECESSARY TO MAINTAIN CLEAN STREETS AND AT A MINIMUM OF THE END OF THE DAY.
- 6. AN INSPECTION SHALL BE MADE WEEKLY. ALL OBSERVED DEFICIENCIES OF THE BEST MANAGEMENT PRACTICES (BMPs) WILL BE RECORDED AND REPAIRED AS SOON AS POSSIBLE.
- 7. SEDIMENT SHALL BE REMOVED FROM ALL EROSION CONTROL DEVICES WHEN SEDIMENT REACHES 50% OF THE DEVICE CAPACITY.
- 8. A SOLID WASTE CONTAINER SHALL BE PROVIDED FOR SOLID WASTE REMOVAL AS NEEDED. LOCATION TO BE SHOWN ON THE MAP AFTER INSTALLATION
- 9. A TEMPORARY SANITARY SEWER CONTAINER SHALL BE PROVIDED AS NEEDED. LOCATION TO BE SHOWN ON THE MAP AFTER INSTALLATION.
- 10. A CONCRETE WASTE PIT SHALL BE PROVIDED AS NEEDED DURING THE CONSTRUCTION OF THE SITE. LOCATION TO BE SHOWN ON THE MAP AFTER INSTALLATION
- 11. TOTAL AREA IS 50.4 ACRES, TOTAL DISTURBED IS 21.0 ACRES.

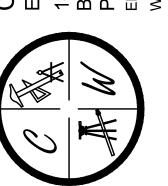
C600

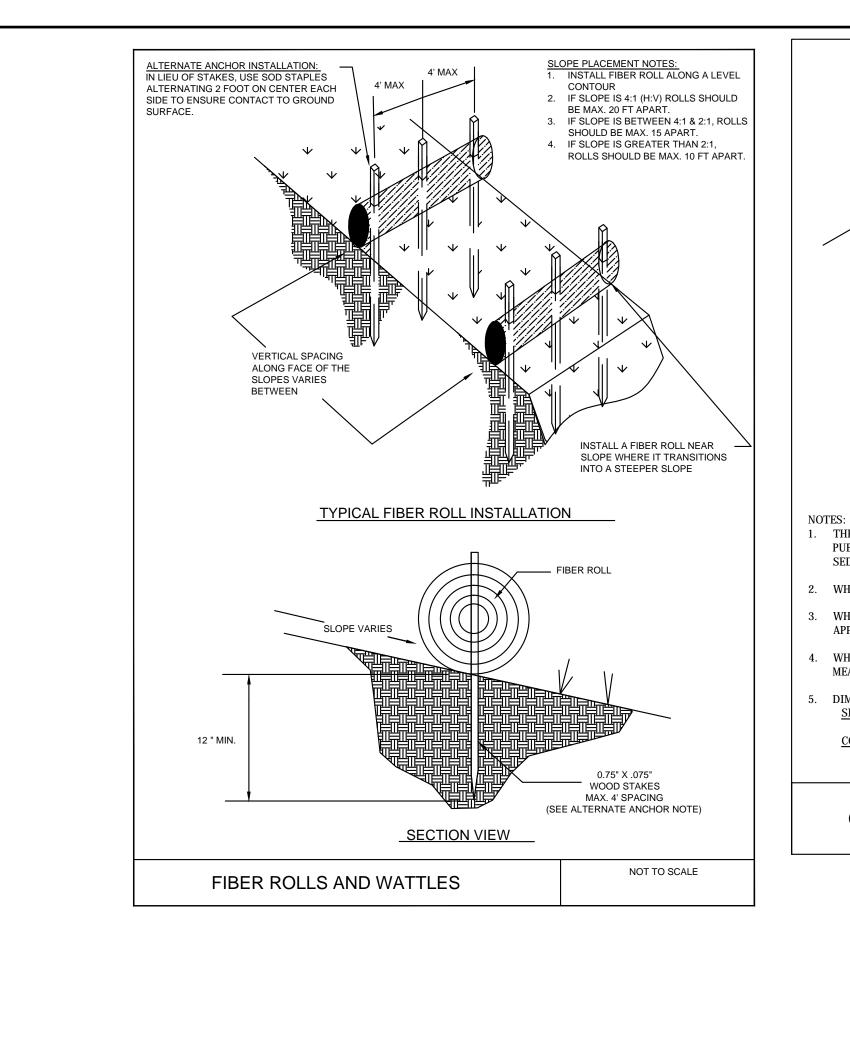


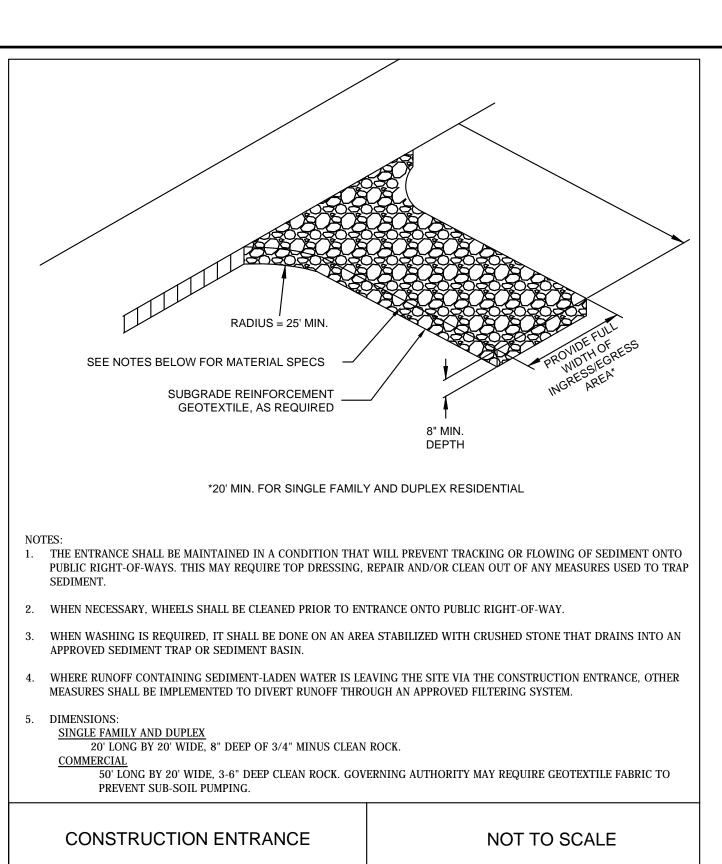
 Δ \Box S 0

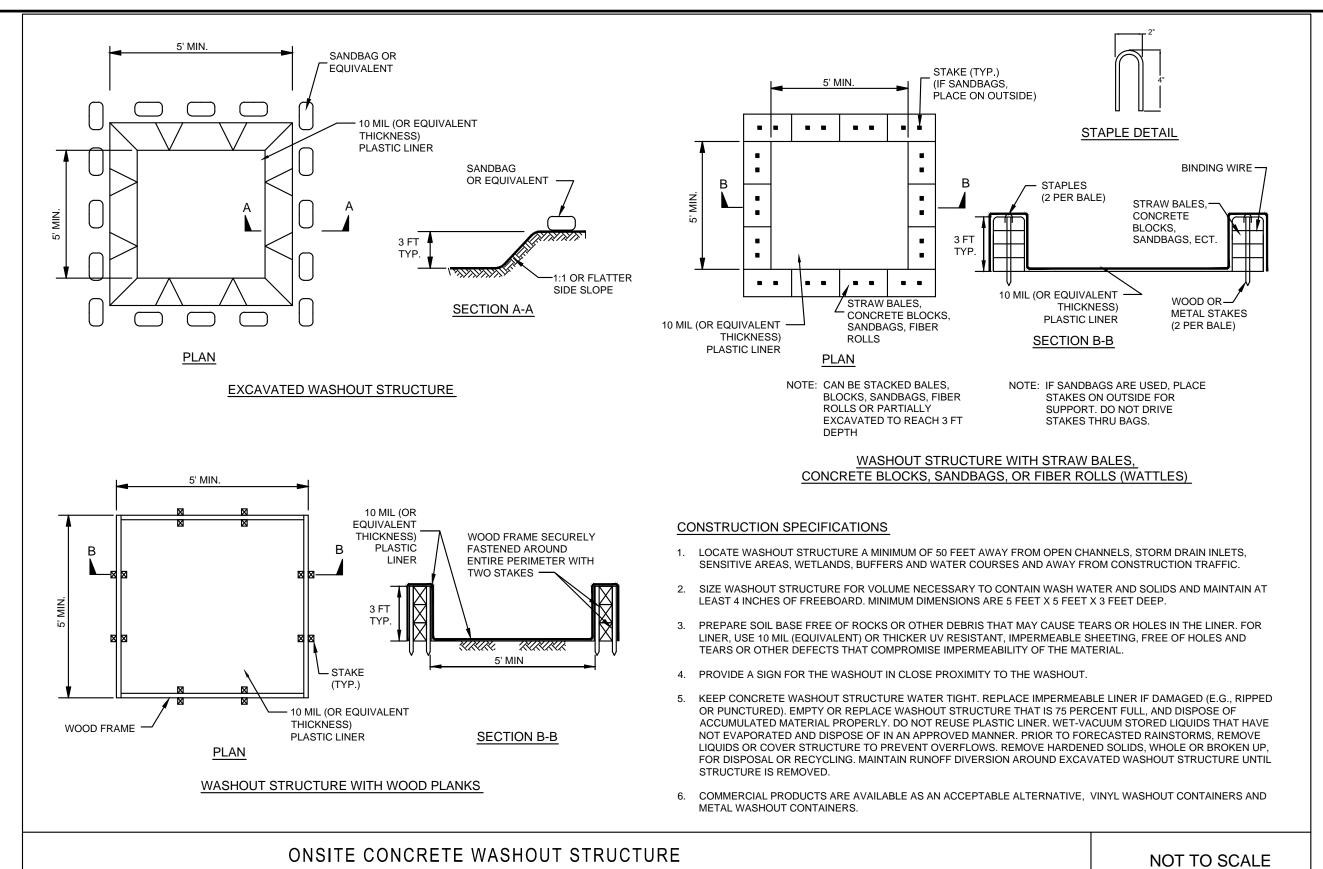
DATE: 3/26/14 REV: 8-23-16

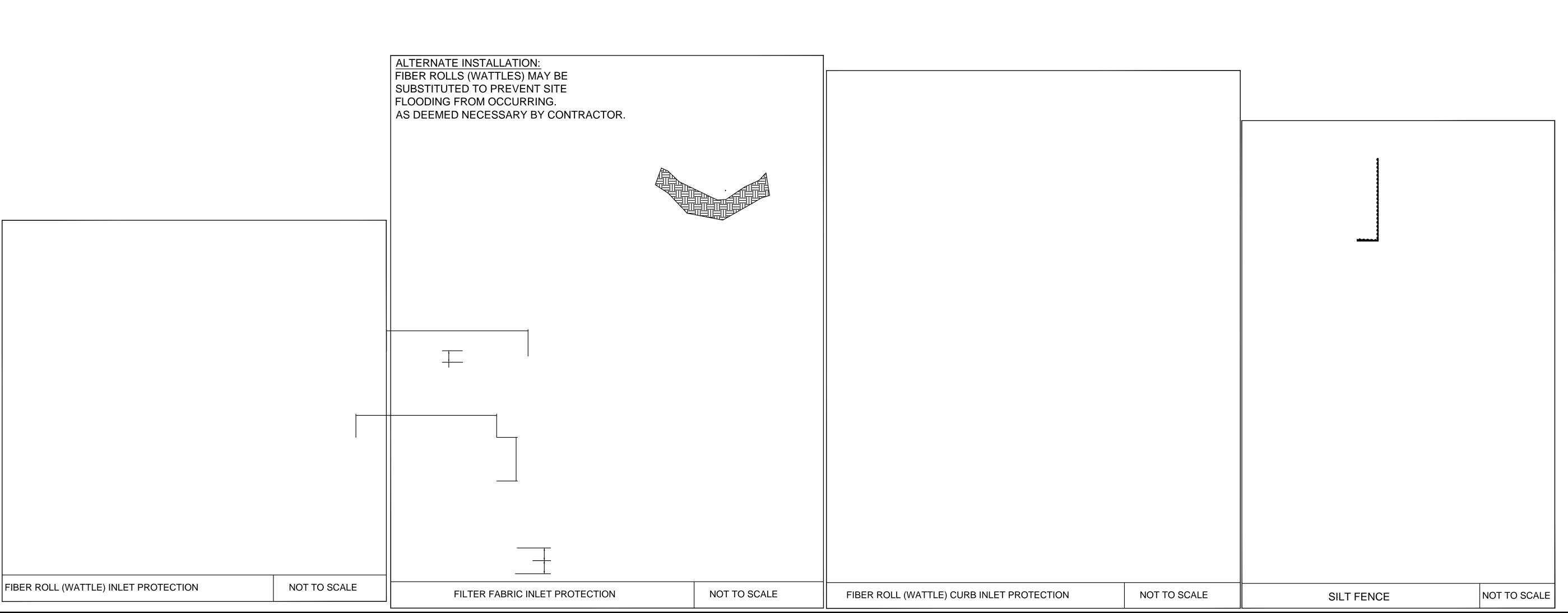
DRAWN BY: BGW














C601

EROSION EDIMENT

SBORO JONE

REV: 8-23-16

DATE: 3/26/14

