Receipt Date 07/18/2016 16:00 Receipt Print Date 07/18/2016

CITY OF JONESBORO
300 S. Church St. Ste 106
PO Box 1845
JONESBORO, AR 72403-1845
870-932-3042
For Permit Inspections call 870-933-4602

CR 01-000-0150-00		567.65	
Proof of Publication again) 01-000-0516-00	on (run ad	65.65	
MAPC/ BZA- rezoning hnson Ave RZ16-15 01-000-0155-00	g 2100 E Jo	302.00	
Zoning Signs Depos ng 2100 E Johnson		200.00	
Total		567.65	
Check 3096 Change		567.65	

Josh Olson

Customer #: 000000

Cashier: TMMoss Station: TMMOSS


josh olson@jonesbororealty

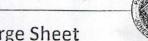


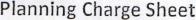




Residential Approvals - F	Planning Review (s	elect all that ap	ply) 01-0731:	
Single Family Dwelling			Detached/Accessory B	ldg
Single Family Additions	Single Family Al	terations	Swimming Pools	
Walls, Fences, Decks Etc	Multi Family Ad	ditions	Multi Family Accessor	/ Bldg
Commercial Approvals -	Planning Review (	select all that ap	oply) 01-0732:	
BuildingSqft	. Interior Alterati	ons/Repairs	Awnings/Canopies	
Accessory Bldgs, etc.	Parking Lots		Landfill and Extraction	
Gravel Mining	Change of Use		Storage Tanks	
Temp Tents, Trailers & S	tructures			
Residential Zoning Distric	ts: (Zoning Map A	Amendments) 0	1-0516: #	
Single Family Districts	Acres	.52	V 100 = 5200	)
Multi Family Districts	.52 Acres	fee		)
Non-Residential Zoning D	istricts: (Zoning N		The state of the s	
Zoning Map Amendmen			\$1302.CC	)
Special District Application	ons 01-0516:			
☐ Village Residential Overl	ay	JMA-O, Jonesboro N	viunicipal Overlay District	
Planned Development D			minary, final, modification)	
Board of Zoning Appeals	Fee 01-0516:			
Residential	Commercial	Conditional Use	Compatible Non-Confe	orming Use
Subdivision Planning Fee				
Minor Plats & Replats		MAPC Approval:	Lots	Acres
On/Off-Premise Signage				neres
Billboards	High Rise Inters		Bulletin Board	f Confi
Construction Sign		The state of the s		sqftSqft
Directional SignS		TO SERVICE OF THE PROPERTY OF		sqftSqft
Promo Event	Special Event Si		Grand Openin	
Corner or Interior Parcel		Faces		a - 6/1
Zoning Sign Deposit 01-0	0155: 📈 /	Number of Signs	X 200 = 200	
Mapping and Duplicating				
8 1/2" x 11" BW Copies	8 ½" x 11" Color		er Size Page Zonin	g Resolution
Zoning Map 36"x50"	Land Use (36"x4		x17" Map	g Resolution
Property Owner Search/			ning Certification Letter	- 5 6 DII: 1
, , ,	Fide Map		mig Certification cetter	Proof of Publicat
Total Pages	_		14.	1-65 65
Description! Kezoning		Fotal Amount Due:	\$502.00 +	65.65.65
2100 00	1000	D-	11 -15	AGC # 3096
Site: Address: 200 901	nson 1	racking No.: \	_10-10	MGC # 3076
Sost alson.	- (KO Invest	TMENTS	əm	6.16.16
Customer	Customer#		City Official	Date







Residential Approvals - Planning Review (select all the	nat apply) 01-0731:
Single Family Dwelling Multiple Family Dwelling	Detached/Accessory Bldg
Single Family Additions Single Family Alterations	Swimming Pools
Walls, Fences, Decks Etc Multi Family Additions	Multi Family Accessory Bldg
Commercial Approvals - Planning Review (select all t	:hat apply) 01-0732:
BuildingSqft. Interior Alterations/Repairs	Awnings/Canopies
Accessory Bldgs, etc. Parking Lots	Landfill and Extraction
Gravel Mining Change of Use	Storage Tanks
Temp Tents, Trailers & Structures	
Residential Zoning Districts: (Zoning Map Amendme	nts) 01-0516: #
Single Family DistrictsAcres	$52 \times 100 = 52.00$ fee $250.00$
Multi Family Districts Acres	Cee 250.00
Non-Residential Zoning Districts: (Zoning Map Amer	idments) 01-0516:
Zoning Map AmendmentsAcres	\$1302.00
Special District Applications 01-0516:	
	esboro Municipal Overlay District
[H. 1982]	e (preliminary, final, modification)
Board of Zoning Appeals Fee 01-0516:	
Residential Commercial Conditional	Use Compatible Non-Conforming Use
Subdivision Planning Fees 01-0733:	
Minor Plats & Replats Reviews MAPC Appr	roval:LotsAcres
On/Off-Premise Signage Permits - Planning Review	
Billboards High Rise Interstate fa	
Construction Sign Ground Sign Sqft	Wall & AwningSqft
Directional SignSqft Pole SignSqft	Marquee SignSqft
Promo Event Special Event Sign	Grand Opening Sign
Corner or Interior Parcel SignSqft Faces	
Zoning Sign Deposit 01-0155: Number	of Signs X 200 = 200
Mapping and Duplicating Services Per Page 01-073	
8 ½" x 11" BW Copies 8 ½" x 11" Color Map	Over Size Page Zoning Resolution
Zoning Map 36"x50"  Land Use (36"x44")	11"x17" Map
Property Owner Search/Plat Map	Zoning Certification Letter
Total Pages	XIV 12
Total rages	14-12
Description! Kooning Total Amoun	t Due: #502.00 Mel 119
Site: Address: 2100 Schoon Tracking No.:	P711-15
Site: Address: 200 Shoon Tracking No.:	7/10 10
9054 alson - (KO Investments	2m 6.16.16
Customer #	City Official Date