Greensborough Village Town Center

JONESBORO, ARKANSAS







Request for Rezoning

- Rezone site containing 201.23 acres from R-1 and C-3 LUO to TC-0, Town Center Overlay District
- Current/Future Land Use Map recommends site as a Commercial Node
- Request complies with Approval Criteria
- Received unanimous recommendation from Planning Commission

Town Center Overlay District

To promote the development of a pedestrian oriented, mixed-use district in which a variety of retail, commercial, office, civic, and residential uses are permitted.

Town Center Overlay District – Key Design Elements

- Embrace Open Space and Gathering Places
- Compact Concentration of Uses
- Encourage a Sense of Place
- Aesthetic Design Attention to Detail

Creating Great Places...









A Place where People want to Live...











A Place where People want to Work...











A Place where People want to Play...



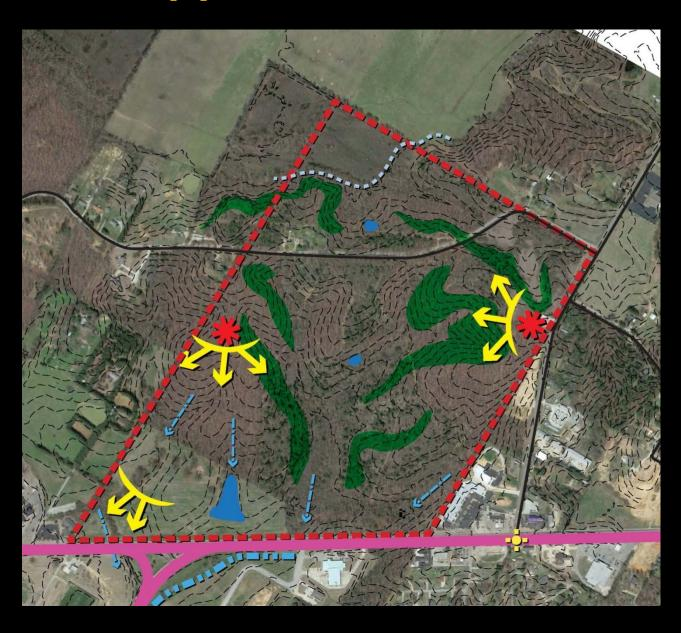




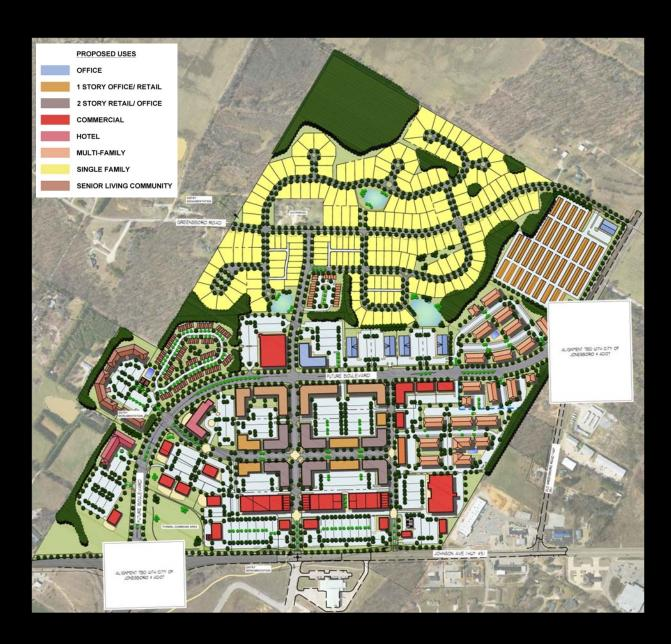




Site Opportunities



- Proximity to ASU
- GentleSlopingTopography
- RoadAccess



- Mixed-Use
- Density by Design
- Connected to Community
- PedestrianFriendly

Greensborough Village Town Center

























Walkable & Transit Supportive



- Sidewalks & Pathways
- Pedestrian-Oriented
- TransitSupportiveDesign

Street Circulation Hierarchy




- Hierarchy of Streets
- Interconnecte d Streets
- Pedestrian-Friendly Intersections

Open Space



- Usable Open Spaces
- GatheringPlaces
- Connection toCommunity

Development Guidelines



Questions?







