

APPRAISAL OF REAL PROPERTY

LOCATED AT:

1001 Creath Ave See Permanent Right-of-Way in Addendum Jonesboro, AR 72401

FOR:

City of Jonesboro 300 S Church St Jonesboro, AR 72401

AS OF:

August 17, 2020

BY: Bob Gibson Bob Gibson and Associates Inc. P O Box 3071 420 W Jefferson, Suite A Jonesboro, AR 72401

August 18, 2020

City of Jonesboro 300 S Church St Jonesboro, AR 72401

Re: Property: 1001 Creath Ave Jonesboro, AR 72401 Borrower: N/A (Owner: Mamie Bennett) File No.:

Pursuant to your request, I have prepared an appraisal report of the property captioned in the "Summary of Salient Features" which follows. As you have requested, I have prepared this report in accordance with most area lenders. To the best of my knowledge, this report conforms to the current requirements prescribed by the Uniform Standards of Professional Appraisal Practice of the Appraisal Standards Board of the Appraisal Foundation (as required by the Financial Institutions Reform, Recovery and Enforcement Act (FIRREA)).

The accompanying report is based on a site inspection of improvements, investigation of the subject neighborhood area of influence, and review of sales, cost, and income data for similar properties. This appraisal has been made with particular attention paid to applicable value-influencing economic conditions and has been processed in accordance with nationally recognized appraisal guidelines.

The value conclusions stated herein are as of the effective date as stated in the body of the appraisal, and contingent upon the certification and limiting conditions attached. The person (s) signing this report have the knowledge and experience to complete this assignment competently. Please do not hesitate to contact me or any of my staff if we can be of additional service to you.

Bob Gibson

SUMMARY OF SALIENT FEATURES

	Subject Address	1001 Creath Ave
	Legal Description	See Permanent Right-of-Way in Addendum
NOI	City	Jonesboro
SUBJECT INFORMATION	County	Craighead
ECT INF	State	AR
SUBJI	Zip Code	72401
	Census Tract	0001.02
	Map Reference	27860
RICE	Sale Price \$	N/A
SALES PRICE	Date of Sale	N/A
ENT	Client	City of Jonesboro
CLIENT	Appraiser	Bob Gibson
	Size (Square Feet)	N/A
S	Price per Square Foot \$	
DESCRIPTION OF IMPROVEMENTS	Location	Suburban
IMPRO	Age	N/A
TION OF	Condition	N/A
SCRIPT	Total Rooms	N/A
DE	Bedrooms	N/A
	Baths	N/A
SER	Appraiser	Bob Gibson
APPRAISER	Date of Appraised Value	August 17, 2020
VALUE	Final Estimate of Value \$	544.00

LAND APPRAISAL REPORT

ppraisal Report						File No.	
Borrower N/A (Own	ner: Mamie Bennett)			Census Tract	0001.02 M	lap Reference _27860	
Property Address 100	01 Creath Ave						
6 City Jonesboro			raighead	State AR		Zip Code <u>72401</u>	
Legal Description Se	e Permanent Right-of-W						
Sale Price \$ N/A	Date of Sale _N	I/A Loan Term	N/A yrs.	Property Rights Ap	oraised 🛛 🔀 Fe	ee Leasehold	De Minimis PUD
Actual Real Estate Taxes		Loan charges to be paid	by seller \$ N/A	Other sales conce	ssions <u>N/A</u>		
Lender/Client <u>City c</u>			Address	300 S Church St,	Jonesboro, AF	R 72401	
Occupant Vacant La	and Appraiser	Bob Gibson	Instructio	ns to Appraiser Dete	rmine the mar	ket value of the lan	d.
		<u> </u>					
Location	Urban	🔀 Suburban	Rural			Good	Avg. Fair Poor
Built Up	Uver 75%	25% to 75%	Under 2		ment Stability		
Growth Rate	Fully Dev. 📃 Rapid	Steady	Slow		ience to Employme	ent 📃	
Property Values	Increasing	Stable	Declinir	ů,	ience to Shopping		
Demand/Supply	Shortage	🖂 In Balance	Oversu		ience to Schools		
Marketing Time	Under 3 Mo		Over 6		icy of Public Trans	portation	
	50% 1 Family <u>10</u> % 2-4 Far	nily <u> </u>	_% Condo <u>15</u> % Co		tional Facilities		
	15% Industrial 5% Vacant	%		- '	icy of Utilities		
Change in Present Land	·	Likely (*)			y Compatibility		
	(*) From	To			ion from Detriment		
Predominant Occupancy		Tenant	% Vacant		and Fire Protection		
Single Family Price Ran		· /	dominant Value \$ <u>15</u>	<u>, </u>	Appearance of Pro	operties	
Single Family Age	<u> </u>	2 <u>40+</u> yrs. Predom	inant Age	40 yrs. Appeal	to Market		
Commente including the	an fantara, favorable ar unfavor	able offecting merketability	(a a public parka cab		Cubicatio b		n Ave to the
	se factors, favorable or unfavor					ound by E Johnso	
	Berry Pkwy to the east				west. The are	ea is located within	reasonable
commuting distan	ce of public schools, are	ea shopping, employ	ment, medical la	cillies, etc.			
Dimensions See Po	ermanent Right-of-Way	in Addondum	_	544 Sq. Ft. a	ar Aoroo	Cornel	: Lot
Zoning classification	R-2, Residential			Present Improvements		do not conform to zoning	
Highest and best use		her (specify)					gregulations
Public	Other (Describe)	OFF SITE IMPROVEMEN		Generally Level			
Elec.		Access Public		644 +/- Sq Ft			
Gas		ce_Asphalt		Rectangular			
Water 🖂							
San. Sewer 🕅		Storm Sewer 🗌 🖂 Cu	rb/Gutter Drainage	Appears Adequa	ate		
Un	derground Elect. & Tel.	Sidewalk Str		operty located in a HUD		lood Hazard Area?	🖂 No 🗌 Yes
Comments (favorable or u	nfavorable including any apparent a	idverse easements, encroachn	nents, or other adverse co	onditions):	No apparent a	dverse easements	or
encroachments n	oted during the physical	inspection.					
	cited three recent sales of pro						
	arket reaction to those items of an the subject property, a min						
	ct property, a plus (+) adjustm				ii a siyiiildant iten		
ITEM	SUBJECT PROPERTY	COMPARABLE		COMPARABLE	NO 2	COMPARAE	
Address 1001 Crea		See Addenda			. NO. 2		
Jonesborg							
Proximity to Subject		1.71 miles N					
Sales Price	\$ N/A		\$		\$		\$
Price	\$		\$		\$		\$
Data Source	Inspection/Tax Rec		· · · · · ·		·		Ŧ
Date of Sale and	DESCRIPTION	DESCRIPTION	+ ()\$ Adjust.	DESCRIPTION	+ ()\$ Adjust.	DESCRIPTION	+ ()\$ Adjust.
Time Adjustment	N/A						
Location	Suburban						
Site/View	544						
							1
Sales or Financing	N/A						
Concessions							
			\$	+ -	\$	+ –	1
Net Adj. (Total)							\$
Indicated Value							
Indicated Value of Subject		Net %	\$		\$	Net %	\$
Indicated Value of Subject Comments on Market D		Net % are stable in subject	s market area. E	mployment is stat	le. Typical ma		\$
Indicated Value of Subject Comments on Market D	ata: <u>Property values</u> raiser's research; as we	Net % are stable in subject	s market area. E	mployment is stat	le. Typical ma		\$
Indicated Value of Subject Comments on Market D based on this app	raiser's research; as we	Net % are stable in subject* ell as, discussions wi	s market area. E th other real esta	mployment is stak te professionals in	the area.	arketing time is 4-6	\$ months
Indicated Value of Subject Comments on Market D based on this app Comments and Condition	raiser's research; as we ns of Appraisal: <u>The sub</u>	Net % are stable in subject' ell as, discussions wi	s market area. E th other real esta sed is part of Par	mployment is stab te professionals in cel #01-144173-0	the area.	arketing time is 4-6 Permanent Right-	\$ months of-Way in
Indicated Value of Subject Comments on Market D based on this app Comments and Condition the addendum for	raiser's research; as we ns of Appraisal: <u>The sub</u> full legal description of	Net % are stable in subject [*] ell as, discussions wi ject site being apprai the section being ap	s market area. E th other real esta sed is part of Par	mployment is stab te professionals in cel #01-144173-0	the area.	arketing time is 4-6 Permanent Right-	\$ months of-Way in
Indicated Value of Subject Comments on Market D based on this app Comments and Condition the addendum for	raiser's research; as we ns of Appraisal: <u>The sub</u>	Net % are stable in subject [*] ell as, discussions wi ject site being apprai the section being ap	s market area. E th other real esta sed is part of Par	mployment is stab te professionals in cel #01-144173-0	the area.	arketing time is 4-6 Permanent Right-	\$ months of-Way in
Indicated Value of Subject Comments on Market D based on this app Comments and Condition the addendum for maintaining a side	raiser's research; as we ns of Appraisal: <u>The sub</u> full legal description of ewalk and drainage impl	Net % are stable in subject [*] ell as, discussions wi ject site being apprai the section being ap	s market area. E th other real esta sed is part of Par	mployment is stab te professionals in cel #01-144173-0	the area.	arketing time is 4-6 Permanent Right-	\$ months of-Way in
Indicated Value of Subject Comments on Market D based on this app Comments and Condition the addendum for	raiser's research; as we ns of Appraisal: <u>The sub</u> full legal description of	Net % are stable in subject [*] ell as, discussions wi ject site being apprai the section being ap	s market area. E th other real esta sed is part of Par	mployment is stab te professionals in cel #01-144173-0	the area.	arketing time is 4-6 Permanent Right-	\$ months of-Way in
Indicated Value of Subject Comments on Market D based on this app Comments and Condition the addendum for maintaining a side	raiser's research; as we ns of Appraisal: <u>The sub</u> full legal description of ewalk and drainage impl	Net % are stable in subject [*] ell as, discussions wi ject site being apprai the section being ap	s market area. E th other real esta sed is part of Par	mployment is stab te professionals in cel #01-144173-0	the area.	arketing time is 4-6 Permanent Right-	\$ months of-Way in
Indicated Value of Subject Comments on Market D based on this app Comments and Condition the addendum for maintaining a side	raiser's research; as we ns of Appraisal: <u>The sub</u> full legal description of ewalk and drainage important See Addendum.	Net % are stable in subject' are stable in subject' are stable in subject' iect site being apprai the section being ap rovements.	s market area. E th other real esta sed is part of Par	mployment is stat te professionals in cel #01-144173-0 sement and right-c	the area. 5000. See the f-way is for the	Permanent Right- purpose of const	\$ months of-Way in
Indicated Value of Subject Comments on Market D based on this app Comments and Condition the addendum for maintaining a side Final Reconciliation:	raiser's research; as we ns of Appraisal: <u>The sub</u> full legal description of ewalk and drainage important See Addendum.	Net % are stable in subject [*] ell as, discussions wi ject site being apprai the section being ap	s market area. E th other real esta sed is part of Par	mployment is stab te professionals in cel #01-144173-0	the area. 5000. See the f-way is for the	arketing time is 4-6 Permanent Right-	\$ months of-Way in
Indicated Value of Subject Comments on Market D based on this app Comments and Condition the addendum for maintaining a side Final Reconciliation:	raiser's research; as we ns of Appraisal: <u>The sub</u> full legal description of ewalk and drainage import See Addendum.	Net % are stable in subject' are stable in subject' are stable in subject' iect site being apprai the section being ap rovements.	s market area. E th other real esta sed is part of Par	mployment is stat te professionals in cel #01-144173-0 sement and right-c	the area. 5000. See the f-way is for the	Permanent Right- purpose of const	\$ months of-Way in
Indicated Value of Subject Comments on Market D based on this app Comments and Condition the addendum for maintaining a side Final Reconciliation:	raiser's research; as we ns of Appraisal: <u>The sub</u> full legal description of ewalk and drainage import See Addendum.	Net % are stable in subject' are stable in subject' are stable in subject' iect site being apprai the section being ap rovements.	s market area. E th other real esta sed is part of Par	mployment is stat te professionals in cel #01-144173-0 sement and right-c	ble. Typical mathematical mathematical for the area.	Permanent Right- e purpose of consti to be \$ _544.00	\$ of-Way in ructing and
Indicated Value of Subject Comments on Market D based on this app Comments and Condition the addendum for maintaining a side Final Reconciliation:	raiser's research; as we ns of Appraisal: <u>The sub</u> full legal description of ewalk and drainage import See Addendum.	Net % are stable in subject ell as, discussions wi ject site being apprai the section being ap rovements.	s market area. E th other real esta sed is part of Par	mployment is stat te professionals in cel #01-144173-0 sement and right-c	the area. 5000. See the f-way is for the	Permanent Right- purpose of const	\$ of-Way in ructing and

[Y2K]

Main File No.

File No.

Supplemental Addendum

Client	City of Jonesboro		
Property Address	1001 Creath Ave		
City	Jonesboro	County Craighead State AR Zip Code	72401
Appraiser	Bob Gibson		

Scope of Work

This report has been prepared for the The City of Jonesboro. The report has been performed to assist the client with the determining a market value of the section of land described in the Permanent Right-of-Way. If this report is placed in the hands of anyone other than the client, the client shall make such third party aware of all the assumptions and limiting conditions of the assignment. This appraisal is made based on an extraordinary assumption that the division from the parent parcel is as described and no differences exist. The scope of this appraisal consisted of an observation of subject site from public street. Pictures of the site and street were taken and can be found in this report. The MLS, local public records, as well as local comp services were researched for comparable sales in the neighborhood. Those used were deemed the best available. The comparable sales were compared to the subject and adjustments in value were made as deemed appropriate. An opinion of value was then rendered based on the data available. This report is an appraisal and not an environmental inspection.

I have not checked the land records for recorded easements & did not note any apparent adverse easements or encroachments. Any easements, encroachments, restrictions, covenants, etc uncovered through a title search, legal opinion, or property survey should be submitted to the appraiser for consideration. The appraiser reserves the right to analyze all such information and amend the appraised value, if necessary.

Digital Signature

This appraisal report contains digital signatures that meet the requirements of Statement on Appraisal Standards No.8 (SMT-8). The software programs used to transfer the report electronically provide digital signature security features for the appraiser signing the report. The appraiser that has signed (affixed an electronic signature) to this report has ensured that the electronic signature(s) is protected and the appraiser has maintained control of the signature. Per SMT-8 of the Uniform Standards of Professional Appraisal Practice, electronically affixing a signature to a report carries the same level of authenticity and responsibility as an original ink signature on a paper copy report.

Digital Images

Digitized images, such as photographs, maps, exhibits, etc., contained in this report, are unaltered from their original likeness. Digital images, however, may have been modified for formatting, brightness, or resolution. These modifications are made only to reduce file size or enhance readability and do not manipulate the original likeness.

Sales Concessions

No sales concessions were conducted due to them being a traditional occurrence in this market. Not only are they a normal occurrence, but the lack of disclosures of sales concessions is poor. It is not a requirement in the state of Arkansas to disclose sales concessions and disclosing these sales concessions could result in violations of Arkansas law.

Comps Over One Mile

Comparable sales over one mile away were used because they are the best available in this area. Expanding the search to a radius greater than one mile developed sales that are still within the same market. These sales are the best comparables to the subject property and are therefore used in this report.

Comps Over Six Months

A thorough search for comparable sales was made in this market area. Comparables that sold within six months of the date of appraisal were significantly different in location, size, age, conditions and other value influencing items. In the appraisers judgment, the comparables selected are a better indication of value than most recent sales.

Extraordinary Assumption

This appraisal is made based on an extraordinary assumption that the division from the parent parcel is as described and no differences exist.

Exposure Time

The appraiser's opinion of estimated exposure time is 4 to 6 months.

Summary of Subject Property

Per the legal on the Permanent Right-of-Way, the subject property contains 544 +/- Sq Ft. The subject is part of Parcel #01-144173-05000. The subject is located on the corner of S Patrick St and Creath Ave; inside the city limits of Jonesboro, Craighead County. Access to the subject property is average. The topography of the site is generally level and drainage appears adequate. Public utilities are assumed to access the subject site. The subject is within a few miles from public school facilities, restaurants, businesses, retail and medical services.

*The appraiser has not conducted appraisal business on the subject property within the last three years.

*This report complies with Title XI of FIRREA ACT of 1989 amended 012 U.S.C. 3331.

Main File No.

File No.

Client	City of Jonesboro		
Property Address	1001 Creath Ave		
City	Jonesboro	County Craighead State AR Zip Code	72401
Appraiser	Bob Gibson		

LAND COMPARABLE SALES:

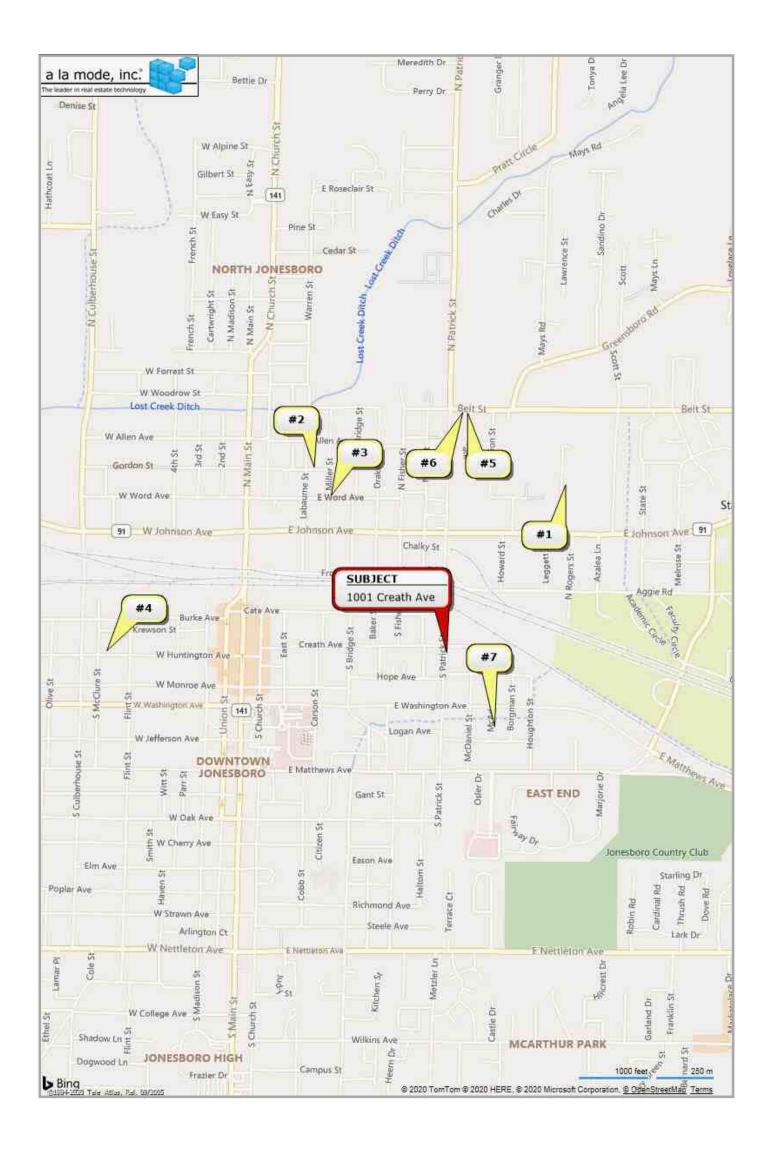
LAND SALE #1: Location: Grantor/Grantee: Date of Sale: Sales Price: Land Size: Price/Sq Ft: Zoning: Source:	304 N Rogers McKee / Hernandez 05/20/2020 \$10,000 6,534 +/- Sq Ft \$1.53 R-2 Book/Page 2020R/010949, Parcel #01-144172-10600
LAND SALE #2: Location: Grantor/Grantee: Date of Sale: Sales Price: Land Size: Price/Sq Ft: Zoning: Source:	406 E Gordon St Jennings / Jackson 03/23/2020 \$10,000 11,200 +/- Sq Ft \$0.89 R-3 Book/Page 2020R/006347, Parcel #01-144181-27400
LAND SALE #3: Location: Grantor/Grantee: Date of Sale: Sales Price: Land Size: Price/Sq Ft: Zoning: Source:	Corner of Miller St & E Word Ave Barker / Rise Key Inc 02/25/2020 \$7,000 11,200 +/- Sq Ft \$0.63 R-3 Book/Page 2020R/004060, Parcel #01-144181-33800
LAND SALE #4: Location: Grantor/Grantee: Date of Sale: Sales Price: Land Size: Price/Sq Ft: Zoning: Source:	632 W Huntington Ave Mancilla / Nunez 02/19/2020 \$5,000 5,600 +/- Sq Ft \$0.89 R-2 Book/Page 2020R/003662, Parcel #01-144183-12900
LAND SALE #5: Location: Grantor/Grantee: Date of Sale: Sales Price: Land Size: Price/Sq Ft: Zoning: Source:	1005 Belt St A R I Properties LLC / Ishmael Development LLC 09/07/2018 \$18,000 22,216 +/- Sq Ft \$0.81 R-3 Book/Page 2018R/018114, Parcel #01-144172-00500
LAND SALE #6: Location: Grantor/Grantee: Date of Sale: Sales Price: Land Size: Price/Sq Ft: Zoning: Source:	1003 Belt St A R I Properties LLC / Ishmael Development LLC 09/07/2018 \$18,000 9,583 +/- Sq Ft \$1.88 R-3 Book/Page 2018R/018112, Parcel #01-144172-00510
LAND SALE #7: Location: Grantor/Grantee: Date of Sale: Sales Price: Land Size: Price/Sq Ft: Zoning: Source:	518 McAdams Clay / Burch Homes LLC 03/26/2018 \$6,000 7,250 +/- Sq Ft \$0.83 R-2 Book/Page 2018R/005873 Parcel #01-144173-18500

Seven Land Sales were used that are all located in the subject's market area. They range in value from \$0.63/Sq Ft to \$1.88/Sq Ft. The mean of the seven sales is \$1.07/Sq Ft and the median is \$0.89/Sq Ft. After the adjustments, a value of \$1.00/Sq Ft is given to the subject property.

\$1.00/Sq Ft x 544 Sq Ft = \$544.00

Comparable Sales Map

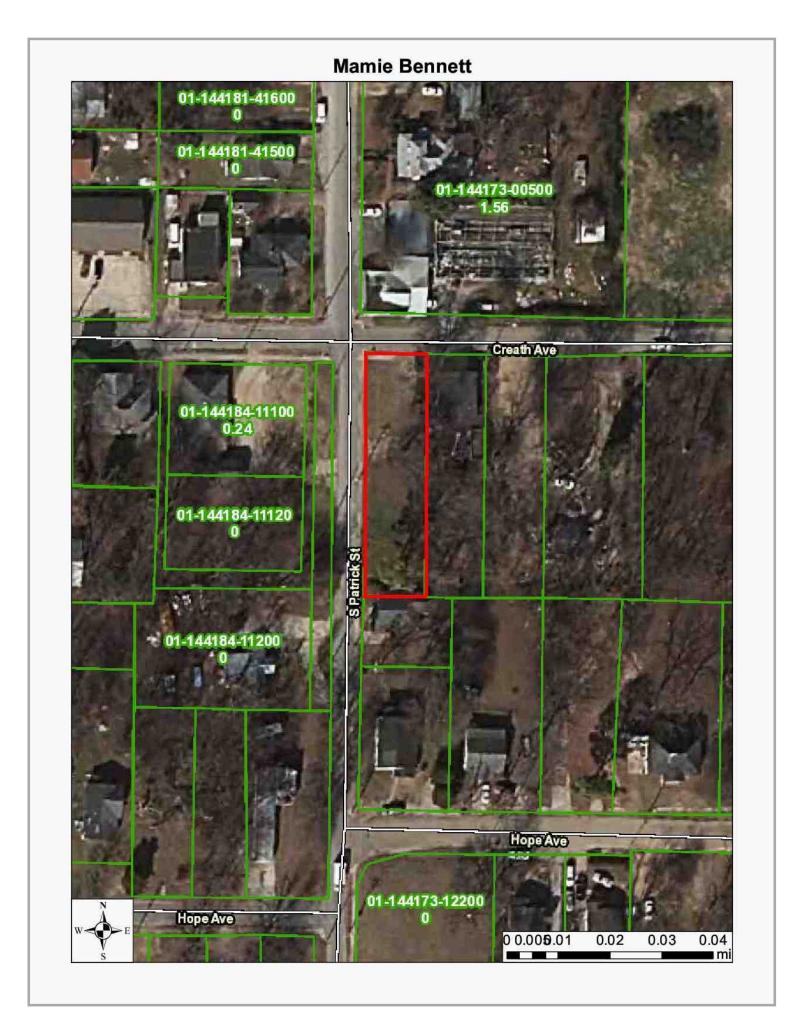
Client	City of Jonesboro		
Property Address	1001 Creath Ave		
City	Jonesboro	County Craighead State AR Zip Co	de 72401
Appraiser	Bob Gibson		



Photograph Addendum

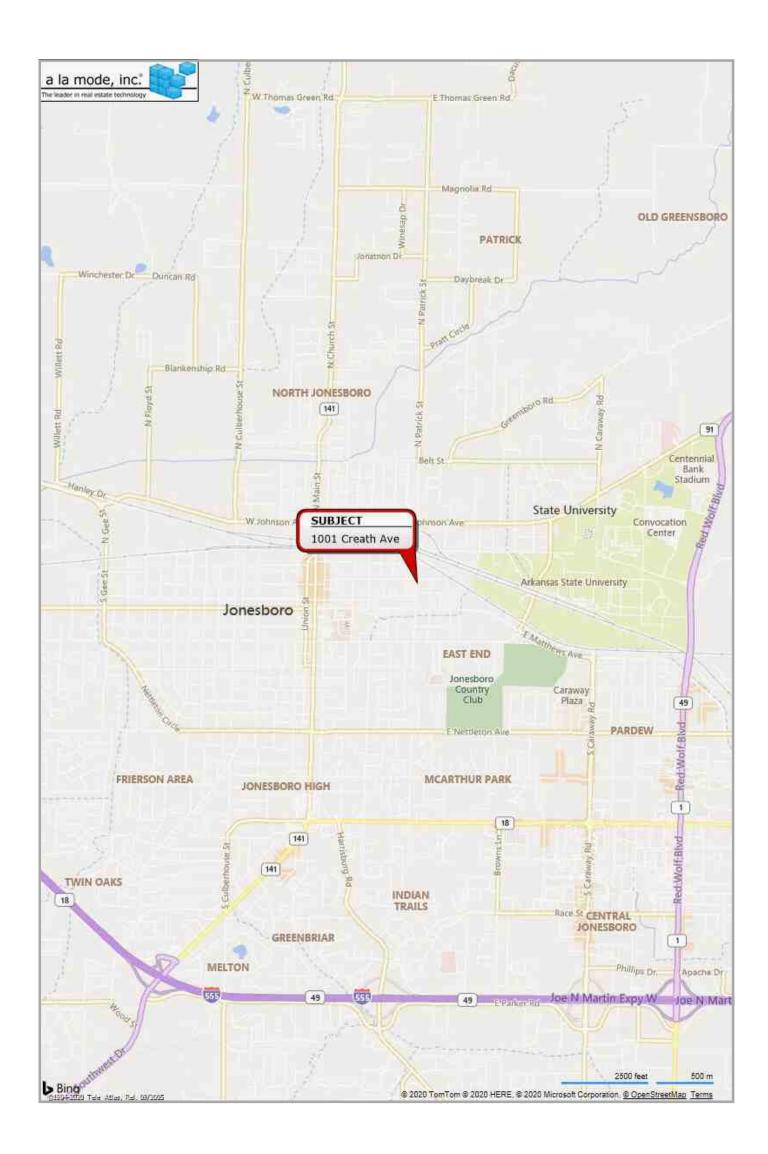
Client	City of Jonesboro							
Property Address	1001 Creath Ave							
City	Jonesboro	Count	V Craighead	State	AR	Zip Code	72401	
Appraiser	Bob Gibson							



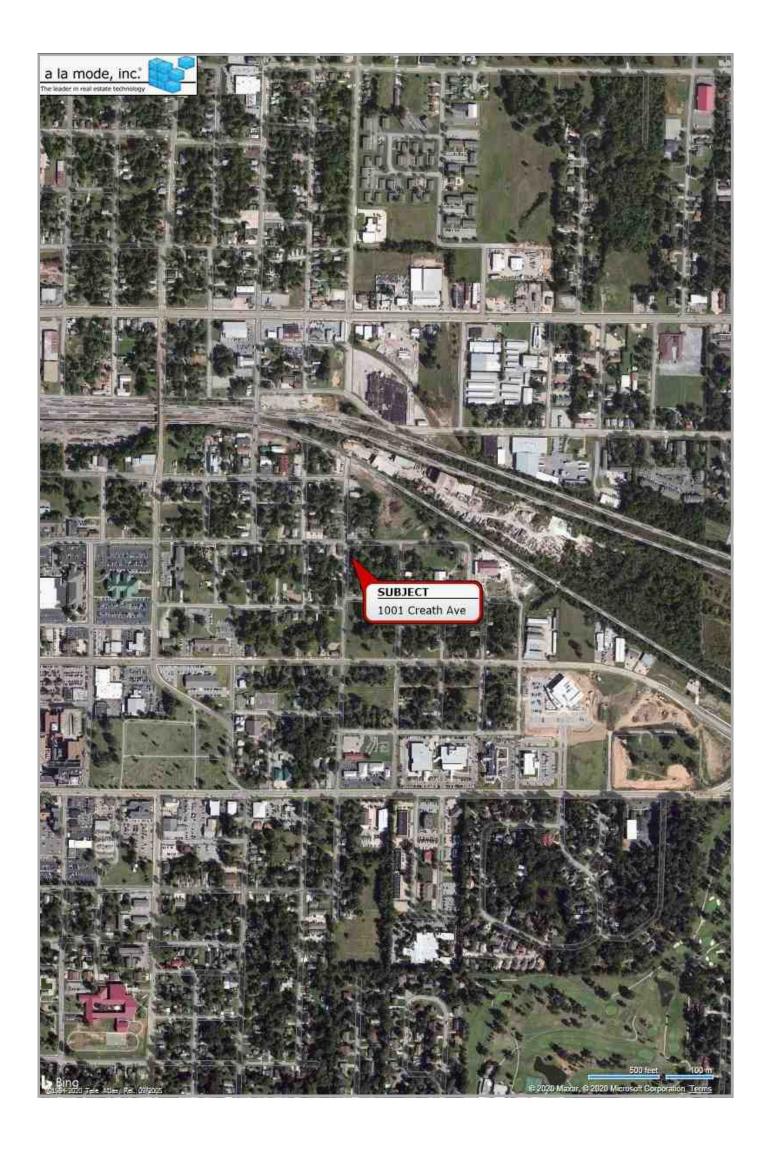


Location Map

Client	City of Jonesboro							
Property Address	1001 Creath Ave							
City	Jonesboro	County (Craighead	State	AR	Zip Code	72401	
Appraiser	Bob Gibson							

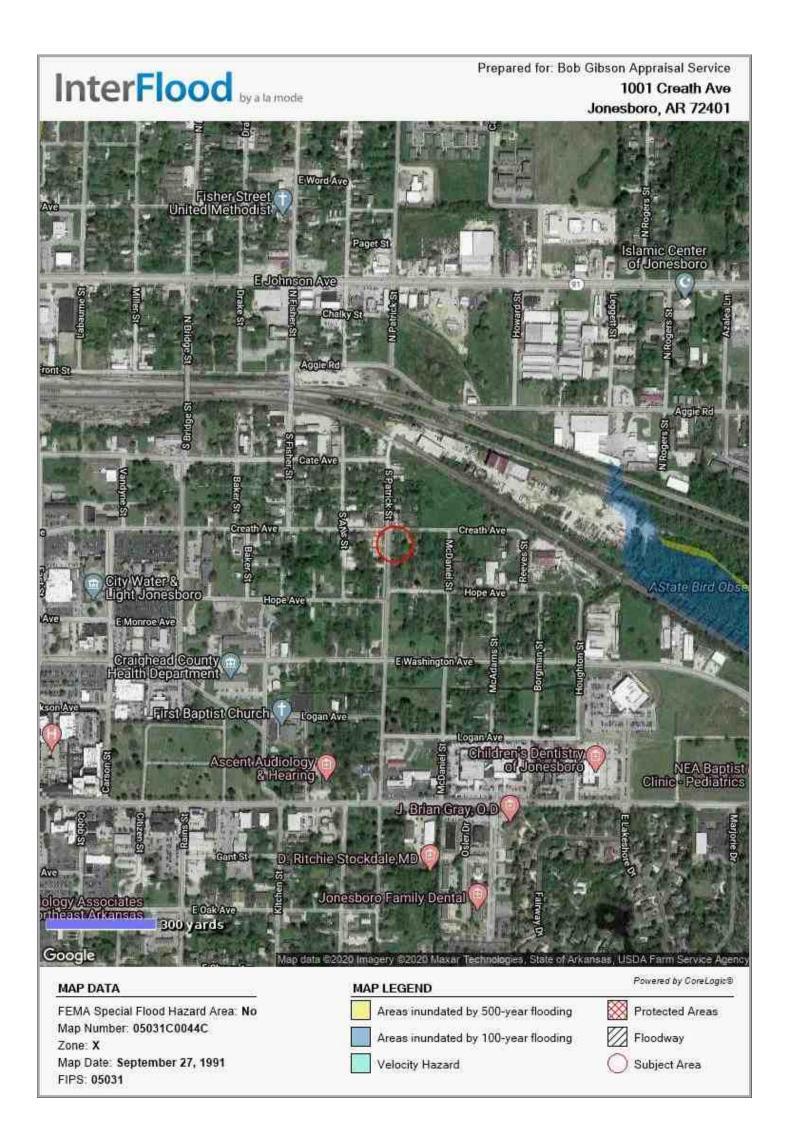


Client	City of Jonesboro				
Property Address	1001 Creath Ave				
City	Jonesboro	County Craighead	State AR	Zip Code 72401	
Appraiser	Bob Gibson				



Flood Map

Client	City of Jonesboro				
Property Address	1001 Creath Ave				
City	Jonesboro	County Craighead	State AR	Zip Code 72401	
Appraiser	Bob Gibson				



Return recorded document to: CITY OF JONESBORO 300 South Church Street Jonesboro, AR 72401

The above space is reserved for Craighead County recording information

PERMANENT RIGHT-OF-WAY

KNOW ALL MEN BY THESE PRESENTS:

That <u>MAMIE BENNETT</u>, hereinafter referred to as Grantor (whether one or more), does hereby dedicate, grant and convey unto the Public, and that the **CITY OF JONESBORO**, a Municipal Corporation of the State of Arkansas, hereinafter referred to as Grantee, does hereby accept on behalf of the public, for use as a permanent right-of-way across the following described real property in Craighead County, State of Arkansas, to-wit:

PART OF LOT 10, BLOCK 1 OF PATRICK'S 1ST ADDITION, JONESBORO, CRAIGHEAD COUNTY, ARKANSAS, BEING MORE PARTICULARLY DESCRIBED AS FOLLOWS:

BEGINNING AT THE NORTHWEST CORNER OF LOT 10, BLOCK 1 OF PATRICK'S 1ST ADDITION, JONESBORO, CRAIGHEAD COUNTY, ARKANSAS; THENCE NORTH 89°42'29" EAST, ALONG THE NORTH LINE OF SAID LOT 10, 41.43 FEET; THENCE SOUTH 00°59'01" WEST, LEAVING SAID NORTH LINE, 13.54 FEET; THENCE NORTH 89°10'56" WEST, 41.37 FEET; THENCE NORTH 00°46'58" EAST, 12.74 FEET TO THE POINT OF BEGINNING, CONTAINING 544 SQ. FT., MORE OR LESS, SUBJECT TO ALL RIGHTS-OF-WAY AND EASEMENTS OF RECORD.

This easement and right-of-way is for the purpose of constructing and maintaining a sidewalk and drainage improvements. Any other use of this area, other than by record owners, shall only be granted by record owners, but they are not precluded from using or granting other use, so long as same does not interfere unreasonably with the express purpose intended.

This grant of easement and right-of-way shall be binding upon the heirs, successors, administrators and assigns of the grantors.

IN WITNESS WHEREOF, the grantors have executed this instrument on the _____ day of _____, 20___.

Owner Info

		BY:
		Signature:
		Name:
		Title:
	ACKNOWLEDG	MENT
STATE OF	_	
COUNTY OF		
On this day before me, the undersigned	officer, personally a	ppeared,
to me well known to be the perso acknowledged that he had executed the	n whose mane is	subscribed to the foregoing instrument, and
WITHESS my hand and seal this	_day of	, 2020.
Notary Public (Signature):	<u>.</u>	
My Commission Expires:		

Main File No.

Parcel Detail Report

Created: 8/13/2020 3:01:09 PM

Parcel Number:		01-144173-050	000			
County Name:		Craighead County				
Property Address:		BENNETT MAMIE 1001 CREATH AVE				
		and a property of the second sec	AR 72401-3206			
Mailing Address:		BENNETT MAI 215 BELT ST JONESBORO	MIE AR 72401-3206			
Collector's Mailing Address :		BENNETT MAI 215 BELT ST				
			AR 72401-3206			
Fotal Acres:		0.00				
Timber Acres:		0.00				
Sec-Twp-Rng:		17-14-04 PT 10/1				
.ot/Block:		and the second sec				
Subdivision:		PATRICKS 1ST	T ADD 50X175 PT LOT 10			
egal Description:				1		
School District:		J JB JONESBO	JRU CITY			
Homestead Parcel?:		No				
Tax Status: Over 65?:		No				
Over 657: Parcel Boundary		No				
-	n Ave				Crea	th Av
ss Creath	n Ave			Leaflet © 20	O20 Microsoft, © 2	
ss <u>-</u> Creath nter	n Ave			Leaflet © 20		
nter	Quantity	Front Width	Rear Width	Leaflet © 24		
and Information		Front Width 50	Rear Width 50		020 Microsoft, © 2	020 TomTom
And Information Land Type RESHS [8,	Quantity	The service of the second s	110000000000000000000000	Depth 1	020 Microsoft, © 2 Depth 2	020 TornTorn
Anter Creath	Quantity	The service of the second s	50	Depth 1 175	020 Microsoft, © 2 Depth 2	020 TomTom Quarte
And Information Land Type RESHS [8, Valuation Information Entry	Quantity	The service of the second s	50 Apprais	Depth 1 175 sed	020 Microsoft, © 2 Depth 2	020 TomTom Quarte Assesse
and Information Land Type RESHS [8; /aluation Information Entry .and:	Quantity	The service of the second s	50 Apprais	Depth 1 175 sed	020 Microsoft, © 2 Depth 2	020 TomTom Quarte Assesse 1,00
and Information Land Type RESHS [8, /aluation Information Entry .and: mprovements:	Quantity	The service of the second s	50 Apprais 5,0	Depth 1 175 sed 000 0	020 Microsoft, © 2 Depth 2	020 TomTom Quarte Assesse 1,00
and Information Land Type RESHS [8, /aluation Information Entry and: mprovements: Total Value:	Quantity	The service of the second s	50 Apprais 5,0	Depth 1 175 sed	020 Microsoft, © 2 Depth 2	020 TomTom Quarte Assesse 1,00
and Information Land Type RESHS [8, /aluation Information Entry and: mprovements: Total Value: Taxable Value: Taxabe Value: Ta	Quantity	The service of the second s	50 Apprais 5,0	Depth 1 175 sed 000 0	020 Microsoft, © 2 Depth 2	020 TomTom Quarte Assesse 1,00 1,00 1,00
A Creath A Crea	Quantity	The service of the second s	50 Apprais 5,0	Depth 1 175 sed 000 0	020 Microsoft, © 2 Depth 2	020 TomTom Quarte Assesse 1,00 1,00 0.042
A Creath A Crea	Quantity	The service of the second s	50 Apprais 5,0	Depth 1 175 sed 000 0	020 Microsoft, © 2 Depth 2	020 TomTom Quarte Assesse 1,00 1,00 0.042 \$42.2
Land Information	Quantity	The service of the second s	50 Apprais 5,0	Depth 1 175 sed 000 0	020 Microsoft, © 2 Depth 2	020 TomTom Quarte Assesse 1,00 1,00 0.042

×

Year	Book			Tax Owed	Tax Paid	Balan	
2019	Current			\$42.20	\$0.00		\$42.20
2018	Current			\$42.20	-\$42.20	\$	
2017	Current			\$42.20	-\$42.20	\$0	
2016	Current			\$42.20	-\$42.20	\$0.0	
Receipts							
Receipt #	Book	Tax Year	ReceiptDate	Cash Amt	Check Amt	Credit Amt	Total
12342	Current	2018	5/13/2019	\$42.20	\$0.00	\$0.00	\$42.20
28079	Current	2017	10/5/2018	\$0.00	\$42.20	\$0.00	\$42.20
31803	Current	2016	10/12/2017	\$0.00	\$42.20	\$0.00	\$42.20

Sales History

▷No sales history available

ENVIRONMENTAL ADDENDUM

<u>APPARENT</u>* HAZARDOUS SUBSTANCES AND/OR DETRIMENTAL ENVIRONMENTAL CONDITIONS

Client	City of Jonesboro					
Address	1001 Creath Ave					
City	Jonesboro	County Craighead	State	AR	Zip code	72401
Appraiser	Bob Gibson					

*Apparent is defined as that which is visible, obvious, evident or manifest to the appraiser.

This universal Environmental Addendum is for use with any real estate appraisal. Only the statements which have been checked by the appraiser apply to the property being appraised.

This addendum reports the results of the appraiser's routine inspection of and inquiries about the subject property and its surrounding area. It also states what assumptions were made about the existence (or nonexistence) of any hazardous substances and/or detrimental environmental conditions. The appraiser is not an expert environmental inspector and therefore might be unaware of existing hazardous substances and/or detrimental environmental conditions which may have a negative effect on the safety and value of the property. It is possible that tests and inspections made by a qualified environmental inspector would reveal the existence of hazardous materials and/or detrimental environmental conditions on or around the property that would negatively affect its safety and value.

DRINKING WATER

- x Drinking Water is supplied to the subject from a municipal water supply which is considered safe. However the only way to be absolutely certain that the water meets published standards is to have it tested at all discharge points.
- Drinking Water is supplied by a well or other non-municipal source. It is recommended that tests be made to be certain that the property is supplied with adequate pure water.
- x Lead can get into drinking water from its source, the pipes, at all discharge points, plumbing fixtures and/or appliances. The only way to be certain that water does not contain an unacceptable lead level is to have it tested at all discharge points.

x The value estimated in this appraisal is based on the assumption that there is an adequate supply of safe, lead-free Drinking Water.

Comments

SANITARY WASTE DISPOSAL

- x Sanitary Waste is removed from the property by a municipal sewer system.
- Sanitary Waste is disposed of by a septic system or other sanitary on site waste disposal system. The only way to determine that the disposal system is adequate and in good working condition is to have it inspected by a gualified inspector.
- X The value estimated in this appraisal is based on the assumption that the Sanitary Waste is disposed of by a municipal sewer or an adequate properly permitted alternate treatment system in good condition.

Comments

SOIL CONTAMINANTS

x There are no apparent signs of Soil Contaminants on or near the subject property (except as reported in Comments below). It is possible that research, inspection and testing by a qualified environmental inspector would reveal existing and/or potential hazardous substances and/or detrimental environmental conditions on or around the property that would negatively affect its safety and value.

x The value estimated in this appraisal is based on the assumption that the subject property is free of Soil Contaminants.

Comments _

ASBESTOS

N/A All or part of the improvements were constructed before 1979 when Asbestos was a common building material. The only way to be certain that the property is free of friable and non-friable Asbestos is to have it inspected and tested by a gualified asbestos inspector.

N/A The improvements were constructed after 1979. No apparent friable Asbestos was observed (except as reported in Comments below).

N/A The value estimated in this appraisal is based on the assumption that there is no uncontained friable Asbestos or other hazardous Asbestos material on the property.

Comments

	PCBs (POLYCHLORINATED BIPHENYLS)
x x x	There were no <u>apparent</u> leaking fluorescent light ballasts, capacitors or transformers anywhere on or nearby the property (except as reported in Comments below). There was no <u>apparent</u> visible or documented evidence known to the appraiser of soil or groundwater contamination from PCBs anywhere on the property (except as reported in Comments below). as reported in Comments below). The value estimated in this appraisal is based on the assumption that there are no uncontained PCBs on or nearby the property.
Comm	ents
	RADON
x x x x	RADON The appraiser is not aware of any Radon tests made on the subject property within the past 12 months (except as reported in Comments below). The appraiser is not aware of any indication that the local water supplies have been found to have elevated levels of Radon or Radium. The appraiser is not aware of any nearby properties (except as reported in Comments below) that were or currently are used for uranium, thorium or radium extraction or phosphate processing. The value estimated in this appraisal is based on the assumption that the Radon level is at or below EPA recommended levels.

Comments

USTs (UNDERGROUND STORAGE TANKS)

х	_There is no apparent visible or documented evidence known to the appraiser of any USTs on the property nor any known historical use of the property that would
	likelv have had USTs.

x There are no apparent petroleum storage and/or delivery facilities (including gasoline stations or chemical manufacturing plants) located on adjacent properties (except as reported in Comments below).

______There are <u>apparent</u> signs of USTs existing now or in the past on the subject property. It is recommended that an inspection by a qualified UST inspector be obtained to determine the location of any USTs together with their condition and proper registration if they are active; and if they are inactive, to determine whether they were deactivated in accordance with sound industry practices.

The value estimated in this appraisal is based on the assumption that any functioning USTs are not leaking and are properly registered and that any abandoned USTs are free from contamination and were properly drained, filled and sealed.

Comments _

NEARBY HAZARDOUS WASTE SITES

x There are no <u>apparent</u> Hazardous Waste Sites on the subject property or nearby the subject property (except as reported in Comments below). Hazardous Waste Site search by a trained environmental engineer may determine that there is one or more Hazardous Waste Sites on or in the area of the subject property.

x The value estimated in this appraisal is based on the assumption that there are no Hazardous Waste Sites on or nearby the subject property that negatively affect the value or safety of the property.

Comments _

UREA FORMALDEHYDE (UFFI) INSULATION

N/A All or part of the improvements were constructed before 1982 when UREA foam insulation was a common building material. The only way to be certain that the property is free of UREA formaldehyde is to have it inspected by a qualified UREA formaldehyde inspector.

N/A The improvements were constructed after 1982. No apparent UREA formaldehyde materials were observed (except as reported in Comments below).

N/A _The value estimated in this appraisal is based on the assumption that there is no significant UFFI insulation or other UREA formaldehyde material on the property.

Comments

LEAD PAINT

<u>N/A</u> All or part of the improvements were constructed before 1980 when Lead Paint was a common building material. There is no <u>apparent</u> visible or known documented evidence of peeling or flaking Lead Paint on the floors, walls or ceilings (except as reported in Comments below). The only way to be certain that the property is free of surface or subsurface Lead Paint is to have it inspected by a qualifed inspector.

N/A_The improvements were constructed after 1980. No apparent Lead Paint was observed (except as reported in Comments below).

N/A The value estimated in this appraisal is based on the assumption that there is no flaking or peeling Lead Paint on the property.

Comments

AIR POLLUTION

x _____There are no <u>apparent</u> signs of Air Pollution at the time of the inspection nor were any reported (except as reported in Comments below). The only way to be certain that the air is free of pollution is to have it tested.

The value estimated in this appraisal is based on the assumption that the property is free of Air Pollution.

Comments

WETLANDS/FLOOD PLAINS

x _____The site does not contain any apparent Wetlands/Flood Plains (except as reported in Comments below). The only way to be certain that the site is free of Wetlands/ Flood Plains is to have it inspected by a qualified environmental professional.

x The value estimated in this appraisal is based on the assumption that there are no Wetlands/Flood Plains on the property (except as reported in Comments below).

Comments

MISCELLANEOUS ENVIRONMENTAL HAZARDS

There are no other apparent miscellaneous hazardous substances and/or detrimental environmental conditions on or in the area of the site except as indicated below:
 Excess Noise
 Radiation + Electromagnetic Radiation
 Light Pollution
 Light Pollution
 Acid Mine Drainage
 Agricultural Pollution
 Geological Hazards
 Nearby Hazardous Property
 Infectious Medical Wastes
 Pesticides
 Others (Chemical Storage + Storage Drums, Pipelines, etc.)

The value estimated in this appraisal is based on the assumption that there are no Miscellaneous environmental Hazards (except those reported above) that would negatively affect the value of the property.

When any of the environmental assumptions made in this addendum are not correct, the estimated value in this appraisal may not be valid.

MULTI-PURPOSE SUPPLEMENTAL ADDENDUM FOR FEDERALLY RELATED TRANSACTIONS

Bob Gibson Appraisal Service

Property Address 1001 Creath Ave City Jonesboro County Craighead State AR Zip Code 72401 Appraiser Bob Gibson	Client	City of Jonesboro				
	Property Address	1001 Creath Ave				
Appraiser Bob Gibson	City	Jonesboro	County Craighead State	A	R Zip Code	72401
	Appraiser	Bob Gibson				

This Multi-Purpose Supplemental Addendum for Federally Related Transactions was designed to provide the appraiser with a convenient way to comply with the current appraisal standards and requirements of the Federal Deposit Insurance Corporation (FDIC), the Office of the Comptroller of Currency (OCC), The Office of Thrift Supervision (OTS), the Resolution Trust Corporation (RTC), and the Federal Reserve.

This Multi-Purpose Supplemental Addendum is for use with any appraisal. Only those statements which have been checked by the appraiser apply to the property being appraised.

	PURPOSE & FUNCTION OF APPRAISAL
	urpose of the appraisal is to estimate the market value of the subject property as defined herein. The function of the appraisal is to assist the above-named or in evaluating the subject property for lending purposes. This is a federally related transaction.
\square	EXTENT OF APPRAISAL PROCESS
\boxtimes	The appraisal is based on the information gathered by the appraiser from public records, other identified sources, inspection of the subject property and neighborhood, and selection of comparable sales within the subject market area. The original source of the comparables is shown in the Data Source section of the market grid along with the source of confirmation, if available. The original source is presented first. The sources and data are considered reliable. When conflicting information was provided, the source deemed most reliable has been used. Data believed to be unreliable was not included in the report nor used as a basis for the value conclusion.
	The Reproduction Cost is based on
	Physical depreciation is based on the estimated effective age of the subject property. Functional and/or external depreciation, if present, is specifically addressed in the appraisal report or other addenda. In estimating the site value, the appraiser has relied on personal knowledge of the local market. This knowledge is based on prior and/or current analysis of site sales and/or abstraction of site values from sales of improved properties.
	The subject property is located in an area of primarily owner-occupied single family residences and the Income Approach is not considered to be meaningful. For this reason, the Income Approach was not used.
	The Estimated Market Rent and Gross Rent Multiplier utilized in the Income Approach are based on the appraiser's knowledge of the subject market area. The rental knowledge is based on prior and/or current rental rate surveys of residential properties. The Gross Rent Multiplier is based on prior and/or current analysis of prices and market rates for residential properties.
	For income producing properties, actual rents, vacancies and expenses have been reported and analyzed. They have been used to project future rents, vacancies and expenses.
\boxtimes	SUBJECT PROPERTY OFFERING INFORMATION
	rding to MLS the subject property: has not been offered for sale in the past: 30 days 1 year 3 years. is currently offered for sale for \$
\square	SALES HISTORY OF SUBJECT PROPERTY
	ding to Craighead County Tax Records Has not transferred in the past twelve months. Has transferred Has transferred in the past twelve months. Has transferred In the past twelve months. In the past twelve months. In the past types are listed below and reconciled to the appraised value, either in the body of the report or in the addenda. Date Sales Price Document # Seller Buyer Seller Buyer
\square	FEMA FLOOD HAZARD DATA
\square	Subject property <u>is not located</u> in a FEMA Special Flood Hazard Area. Subject property <u>is located</u> in a FEMA Special Flood Hazard Area.
	Zone FEMA Map/Panel # Map Date Name of Community
	X 05031C0044C 9/27/1991 Jonesboro / Craighead County The community does not participate in the National Flood Insurance Program. The community does participate in the National Flood Insurance Program. It is covered by a regular program. It is covered by a nemergency program.

	JURKENI 3	ALES CONTR	AUI				
		s <u>currently not under</u> scrow instructions <u>w</u>		<u>le for review</u> . The ur	availability of the contract is	explained later in the addenda section.	
The o	contract and/or e	scrow instructions w	vere reviewed.	The following summ	arizes the contract:		
Co	ontract Date	Amendment Dat	te C	Contract Price	Seller		
				luded in the cele			
_		l that personal prope I that personal prope					
Pers	sonal property <u>wa</u>	s not included in the	final value estir	nate.	Estimated contri	ibutory value is \$	
		<u>s included</u> in the fina 1 <u>no financing conce</u>					
_		t the following conce					
				checked for similar o Narket Value defined		adjustments were made, if applicable, so	
	MARKET OV	ERVIEW	Include	e an explanation of c	urrent market conditions and	l trends.	
4-6 local		s is considered a rea discussions with			bject property based on	MLS data, appraiser's know	ledge of the
	ADDITIONAL	. CERTIFICAT	ION				
	Appraiser certifies	•	ioro doualazza	and this report	propored in conformity with	the Uniform Ctandards of Drafassions'	
Appr	raisal Practice ("U	SPAP"), except that	the Departure P	Provision of the USPA	P does not apply.	the Uniform Standards of Professional	
. ,	•			•	ue or direction in value that fa f a subsequent event.	avors the cause of the client, the amount	
()	s appraisal assigni	ment was not based	on a requested	minimum valuation,	a specific valuation, or the a	pproval of a loan.	
	ADDITIONAL	. (ENVIRONM	ENTAL) LI	IMITING CON	DITIONS		
environme environme any appar in this rep hazardous	nental conditions un nental conditions. Irent significant ha port. It is possible as substances or c	The appraiser's rout zardous substances that tests and inspe letrimental environme	ed in this report ine inspection of or detrimental d ections made by ental conditions	of and inquiries about environmental condit y a qualified hazardou	the subject property did not ons which would affect the	on of hazardous substances or detrimenta develop any information that indicated property negatively unless otherwise stated ntal expert would reveal the existence of	
environme environme any appar in this rep hazardous	nental conditions un nental conditions. Irent significant ha port. It is possible as substances or c	nless otherwise state The appraiser's routi zardous substances e that tests and inspe	ed in this report ine inspection of or detrimental d ections made by ental conditions	of and inquiries about environmental condit y a qualified hazardou	the subject property did not ons which would affect the us substance and environme	on of hazardous substances or detrimenta develop any information that indicated property negatively unless otherwise stated ntal expert would reveal the existence of	
environme environme any appar in this rep hazardous	ental conditions u iental conditions. irent significant ha port. It is possible is substances or c ADDITIONAL	nless otherwise state The appraiser's rout zardous substances e that tests and inspe letrimental environme COMMENTS	ed in this report ine inspection of or detrimental ections made by ental conditions	of and inquiries about environmental condit y a qualified hazardou s on or around the pro	the subject property did not ions which would affect the us substance and environme operty that would negatively	on of hazardous substances or detrimenta develop any information that indicated property negatively unless otherwise stated ntal expert would reveal the existence of	
environme environme any appar in this rep hazardous	ental conditions u iental conditions. irent significant ha port. It is possible is substances or c ADDITIONAL	nless otherwise state The appraiser's rout zardous substances e that tests and inspe letrimental environme COMMENTS	ed in this report ine inspection of or detrimental d ections made by ental conditions	of and inquiries about environmental condit y a qualified hazardou s on or around the pro	the subject property did not ions which would affect the us substance and environme operty that would negatively	on of hazardous substances or detrimenta develop any information that indicated property negatively unless otherwise stated ntal expert would reveal the existence of	
environme environme any appar in this rep hazardous	r's Signature	nless otherwise state The appraiser's rout zardous substances e that tests and inspe- letrimental environme . COMMENTS	ed in this report ine inspection of or detrimental of ections made by ental conditions	of and inquiries about environmental condit y a qualified hazardou s on or around the pro- son or around the pro-	the subject property did not ons which would affect the us substance and environme operty that would negatively August 17, 2020	on of hazardous substances or detrimenta : develop any information that indicated property negatively unless otherwise stated ntal expert would reveal the existence of affect its value.	
environme environme any appar in this rep hazardous	ental conditions u rent significant ha port. It is possible is substances or o ADDITIONAL APPRAISER	nless otherwise state The appraiser's rout zardous substances e that tests and inspe letrimental environme COMMENTS	ed in this report ine inspection of or detrimental of ections made by ental conditions	of and inquiries about environmental condit y a qualified hazardou s on or around the pro- sector of a condition s on or around the pro- sector of a condition s of a condition of a condition of a condition s of a condition of a condition of a condition s of a condition of a condition of a condition s of a condition of a condition of a condition of a condition s of a condition of a conditi	the subject property did not ons which would affect the us substance and environme operty that would negatively August 17, 2020 Phone	on of hazardous substances or detrimenta : develop any information that indicated property negatively unless otherwise stated ntal expert would reveal the existence of affect its value.	
Appraiser' Appraiser' State AI	ental conditions u ental conditions. Irent significant ha port. It is possible is substances or of ADDITIONAL APPRAISER International r's Signature r's Signature r's Name (print) IR	nless otherwise state The appraiser's rout zardous substances that tests and inspe- letrimental environme . COMMENTS	ed in this report ine inspection of or detrimental ections made by ental conditions	of and inquiries about environmental condit y a qualified hazardou s on or around the pro- state state con crace state con con crace state con con crace state con con crace state con con crace state con con con con con con con con con con	the subject property did not ons which would affect the us substance and environme operty that would negatively August 17, 2020 Phone	on of hazardous substances or detrimenta : develop any information that indicated property negatively unless otherwise stated ntal expert would reveal the existence of affect its value. Date Prepared <u>08/20/2020</u> #(870) 932-5206	
environme environme any appar in this rep hazardous	APPRAISER ADDITIONAL APPRAISER ADDITIONAL APPRAISER ADDITIONAL APPRAISER ADDITIONAL APPRAISER CO-SIGNING	Inless otherwise state The appraiser's rout zardous substances that tests and inspe- letrimental environmed COMMENTS COMMENTS Bob Gibson License APPRAISER ser has personally in the report was prepar contents of the report appraiser. ser has not personal exterior of the subject per red by the appraiser of including the value reption of the certifica	ed in this report ine inspection of or detrimental of ections made by ental conditions E & LUC E & Certifica 'S CERTIF aspected the su ed by the appra- t including the v ly inspected the ct property and roperty and all of under direct su conclusions an ation regarding	of and inquiries about environmental condit y a qualified hazardou s on or around the pro- son or around the pro-	the subject property did not ons which would affect the is substance and environme operty that would negatively August 17, 2020 Phone 7 nside and out, and has mad ervision of the co-signing ap d the limiting conditions, and ct property and: s listed in the report. ed in the report. ed in the report. gning appraiser. The co-sig ons, and confirms that the ci . The above describes the le	on of hazardous substances or detrimenta : develop any information that indicated property negatively unless otherwise stated ntal expert would reveal the existence of affect its value. Date Prepared <u>08/20/2020</u> #(870) 932-5206	ales
environme environme any appar in this rep hazardous Appraiser Appraiser State _AI C C The (listed respi fully The (has) has i C Co-s The (of th	APPRAISER APPRAISER APPRAISER ADDITIONAL APPRAISER APPRAISER APPRAISER CO-SIGNING	Inless otherwise state The appraiser's rout zardous substances that tests and inspe- letrimental environmed COMMENTS COMMENTS Bob Gibson Comments Bob Gibson License APPRAISER ser has personally in the report was prepar contents of the report appraiser. ser has not personal exterior of the subject per red by the appraiser of including the value reption of the certification ser's level of inspect	ed in this report ine inspection of or detrimental of ections made by ental conditions E & UC Certifica 'S CERTIF aspected the su ed by the appra- t including the v ly inspected the ct property and roperty and all under direct su conclusions an ation regarding tion, involvement	of and inquiries about environmental condit y a qualified hazardou s on or around the pro- son or around the pro-	the subject property did not ons which would affect the is substance and environme operty that would negatively August 17, 2020 Phone 7 nside and out, and has mad ervision of the co-signing ap d the limiting conditions, and ct property and: s listed in the report. ed in the report. ed in the report. gning appraiser. The co-sig ons, and confirms that the ci . The above describes the le	on of hazardous substances or detrimenta develop any information that indicated property negatively unless otherwise stated ntal expert would reveal the existence of affect its value. 	ales
environme environme any appar in this rep hazardous Appraiser Appraiser State _AI C C The (listed respi fully The (has) has i C Co-s The (of th	APPRAISER APPRAISER APPRAISER ADDITIONAL APPRAISER APPRAISER APPRAISER CO-SIGNING	Inless otherwise state The appraiser's rout zardous substances that tests and inspe- letrimental environmed COMMENTS COMMENTS Bob Gibson Comments Bob Gibson License APPRAISER ser has personally in the report was prepar contents of the report appraiser. ser has not personal exterior of the subject per red by the appraiser of including the value reption of the certification ser's level of inspect	ed in this report ine inspection of or detrimental of ections made by ental conditions E & UC Certifica 'S CERTIF aspected the su ed by the appra- t including the v ly inspected the ct property and roperty and all under direct su conclusions an ation regarding tion, involvement	of and inquiries about environmental condit y a qualified hazardou s on or around the pro- son or around the pro-	the subject property did not ons which would affect the is substance and environme operty that would negatively August 17, 2020 Phone 7 nside and out, and has mad ervision of the co-signing ap d the limiting conditions, and ct property and: s listed in the report. ed in the report. gning appraiser. The co-sig pons, and confirms that the co- signed in the report. The above describes the lead	on of hazardous substances or detrimenta develop any information that indicated property negatively unless otherwise stated ntal expert would reveal the existence of affect its value. 	ales
environme environme any appar in this rep hazardous Appraiser State AI State AI Sta	APPRAISER ADDITIONAL ADDITIONAL ADDITIONAL ADDITIONAL ADDITIONAL ADDITIONAL ADDITIONAL ADDITIONAL APPRAISER CO-SIGNING	Inless otherwise state The appraiser's rout zardous substances that tests and inspe- letrimental environmed COMMENTS COMMENTS COMMENTS Substances COMMENTS C	ed in this report ine inspection of or detrimental of ections made by ental conditions E & UC Certifica 'S CERTIF aspected the su ed by the appra- t including the v ly inspected the ct property and roperty and all under direct su conclusions an ation regarding tion, involvement	of and inquiries about environmental condit y a qualified hazardou s on or around the pro- son or around the pro-	the subject property did not ions which would affect the is substance and environme opperty that would negatively August 17, 2020 Phone August 17, 2020 Phone revision of the co-signing ap- d the limiting conditions, and ct property and: a listed in the report. ed in the report. ed in the report. gning appraiser. The co-sig pons, and confirms that the co- signed appraiser. The co-sig pons, and confirms that the co- the above describes the leance SE/CERTIFICATIO	on of hazardous substances or detrimenta develop any information that indicated property negatively unless otherwise stated ntal expert would reveal the existence of affect its value. 	e

DEFINITION OF MARKET VALUE: The most probable price which a property should bring in a competitive and open market under all conditions requisite to a fair sale, the buyer and seller, each acting prudently, knowledgeably and assuming the price is not affected by undue stimulus. Implicit in this definition is the consummation of a sale as of a specified date and the passing of title from seller to buyer under conditions whereby: (1) buyer and seller are typically motivated; (2) both parties are well informed or well advised, and each acting in what he considers his own best interest; (3) a reasonable time is allowed for exposure in the open market; (4) payment is made in terms of cash in U.S. dollars or in terms of financial arrangements comparable thereto; and (5) the price represents the normal consideration for the property sold unaffected by special or creative financing or sales concessions* granted by anyone associated with the sale.

* Adjustments to the comparables must be made for special or creative financing or sales concessions. No adjustments are necessary for those costs which are normally paid by sellers as a result of tradition or law in a market area; these costs are readily identifiable since the seller pays these costs in virtually all sales transactions. Special or creative financing adjustments can be made to the comparable property by comparisons to financing terms offered by a third party institutional lender that is not already involved in the property or transaction. Any adjustment should not be calculated on a mechanical dollar for dollar cost of the financing or concession but the dollar amount of any adjustment should approximate the market's reaction to the financing or concessions based on the appraiser's judgement.

STATEMENT OF LIMITING CONDITIONS AND APPRAISER'S CERTIFICATION

CONTINGENT AND LIMITING CONDITIONS: The appraiser's certification that appears in the appraisal report is subject to the following conditions:

1. The appraiser will not be responsible for matters of a legal nature that affect either the property being appraised or the title to it. The appraiser assumes that the title is good and marketable and, therefore, will not render any opinions about the title. The property is appraised on the basis of it being under responsible ownership.

2. The appraiser has provided a sketch in the appraisal report to show approximate dimensions of the improvements and the sketch is included only to assist the reader of the report in visualizing the property and understanding the appraiser's determination of its size.

3. The appraiser has examined the available flood maps that are provided by the Federal Emergency Management Agency (or other data sources) and has noted in the appraisal report whether the subject site is located in an identified Special Flood Hazard Area. Because the appraiser is not a surveyor, he or she makes no guarantees, express or implied, regarding this determination.

4. The appraiser will not give testimony or appear in court because he or she made an appraisal of the property in question, unless specific arrangements to do so have been made beforehand.

5. The appraiser has estimated the value of the land in the cost approach at its highest and best use and the improvements at their contributory value. These separate valuations of the land and improvements must not be used in conjunction with any other appraisal and are invalid if they are so used.

6. The appraiser has noted in the appraisal report any adverse conditions (such as, needed repairs, depreciation, the presence of hazardous wastes, toxic substances, etc.) observed during the inspection of the subject property or that he or she became aware of during the normal research involved in performing the appraisal. Unless otherwise stated in the appraisal report, the appraiser has no knowledge of any hidden or unapparent conditions of the property or adverse environmental conditions (including the presence of hazardous wastes, toxic substances, etc.) that would make the property more or less valuable, and has assumed that there are no such conditions and makes no guarantees or warranties, express or implied, regarding the condition of the property. The appraiser will not be responsible for any such conditions that do exist or for any engineering or testing that might be required to discover whether such conditions exist. Because the appraiser is not an expert in the field of environmental hazards, the appraisal report must not be considered as an environmental assessment of the property.

7. The appraiser obtained the information, estimates, and opinions that were expressed in the appraisal report from sources that he or she considers to be reliable and believes them to be true and correct. The appraiser does not assume responsibility for the accuracy of such items that were furnished by other parties.

8. The appraiser will not disclose the contents of the appraisal report except as provided for in the Uniform Standards of Professional Appraisal Practice.

9. The appraiser has based his or her appraisal report and valuation conclusion for an appraisal that is subject to satisfactory completion, repairs, or alterations on the assumption that completion of the improvements will be performed in a workmanlike manner.

10. The appraiser must provide his or her prior written consent before the lender/client specified in the appraisal report can distribute the appraisal report (including conclusions about the property value, the appraiser's identity and professional designations, and references to any professional appraisal organizations or the firm with which the appraiser is associated) to anyone other than the borrower; the mortgagee or its successors and assigns; the mortgage insurer; consultants; professional appraisal organizations; any state or federally approved financial institution; or any department, agency, or instrumentality of the United States or any state or the District of Columbia; except that the lender/client may distribute the property description section of the report only to data collection or reporting service(s) without having to obtain the appraiser's prior written consent. The appraiser's written consent and approval must also be obtained before the appraisal can be conveyed by anyone to the public through advertising, public relations, news, sales, or other media.

APPRAISER'S CERTIFICATION: The Appraiser certifies and agrees that:

1. I have researched the subject market area and have selected a minimum of three recent sales of properties most similar and proximate to the subject property for consideration in the sales comparison analysis and have made a dollar adjustment when appropriate to reflect the market reaction to those items of significant variation. If a significant item in a comparable property is superior to, or more favorable than, the subject property, I have made a negative adjustment to reduce the adjusted sales price of the comparable and, if a significant item in a comparable property is inferior to, or less favorable than the subject property, I have made a positive adjustment to increase the adjusted sales price of the comparable.

2. I have taken into consideration the factors that have an impact on value in my development of the estimate of market value in the appraisal report. I have not knowingly withheld any significant information from the appraisal report and I believe, to the best of my knowledge, that all statements and information in the appraisal report are true and correct.

3. I stated in the appraisal report only my own personal, unbiased, and professional analysis, opinions, and conclusions, which are subject only to the contingent and limiting conditions specified in this form.

4. I have no present or prospective interest in the property that is the subject to this report, and I have no present or prospective personal interest or bias with respect to the participants in the transaction. I did not base, either partially or completely, my analysis and/or the estimate of market value in the appraisal report on the race, color, religion, sex, handicap, familial status, or national origin of either the prospective owners or occupants of the subject property or of the present owners or occupants of the properties in the vicinity of the subject property.

5. I have no present or contemplated future interest in the subject property, and neither my current or future employment nor my compensation for performing this appraisal is contingent on the appraised value of the property.

6. I was not required to report a predetermined value or direction in value that favors the cause of the client or any related party, the amount of the value estimate, the attainment of a specific result, or the occurrence of a subsequent event in order to receive my compensation and/or employment for performing the appraisal. I did not base the appraisal report on a requested minimum valuation, a specific valuation, or the need to approve a specific mortgage loan.

7. I performed this appraisal in conformity with the Uniform Standards of Professional Appraisal Practice that were adopted and promulgated by the Appraisal Standards Board of The Appraisal Foundation and that were in place as of the effective date of this appraisal, with the exception of the departure provision of those Standards, which does not apply. I acknowledge that an estimate of a reasonable time for exposure in the open market is a condition in the definition of market value and the estimate I developed is consistent with the marketing time noted in the neighborhood section of this report, unless I have otherwise stated in the reconciliation section.

8. I have personally inspected the interior and exterior areas of the subject property and the exterior of all properties listed as comparables in the appraisal report. I further certify that I have noted any apparent or known adverse conditions in the subject improvements, on the subject site, or on any site within the immediate vicinity of the subject property of which I am aware and have made adjustments for these adverse conditions in my analysis of the property value to the extent that I had market evidence to support them. I have also commented about the effect of the adverse conditions on the marketability of the subject property.

I personally prepared all conclusions and opinions about the real estate that were set forth in the appraisal report. If I relied on significant professional 9. assistance from any individual or individuals in the performance of the appraisal or the preparation of the appraisal report, I have named such individual(s) and disclosed the specific tasks performed by them in the reconciliation section of this appraisal report. I certify that any individual so named is qualified to perform the tasks. I have not authorized anyone to make a change to any item in the report; therefore, if an unauthorized change is made to the appraisal report, I will take no responsibility for it.

SUPERVISORY APPRAISER'S CERTIFICATION:

If a supervisory appraiser signed the appraisal report, he or she certifies and agrees that: I directly supervise the appraiser who prepared the appraisal report, have reviewed the appraisal report, agree with the statements and conclusions of the appraiser, agree to be bound by the appraiser's certifications numbered 4 through 7 above, and am taking full responsibility for the appraisal and the appraisal report.

ADDRESS OF PROPERTY APPRAISED: 1001 Creath Ave	e, Jonesboro, AR 72401
APPRAISER:	SUPERVISORY APPRAISER (only if required):
Signature:	Signature:
Name: Bob Gibson	Name:
Date Signed: 08/20/2020	Date Signed:
State Certification #: CG0247	State Certification #:
or State License #:	or State License #:
State: AR	State:
Expiration Date of Certification or License: 06/30/2021	Expiration Date of Certification or License:
	Did Did Not Inspect Property

Main File No.

	s 1001 Crea	ath Ave						No.	
	Jonesbor			County	Craighead		State AR	Zip Code 7240	1
	Bob Gibs		T IDENTIFI	CATION					
				CATION					
	ort is <u>one</u> of th								
Appra	aisal Report	(A written repo	t prepared under S	Standards Rule	2-2(a) , pursu	ant to the Scope	of Work, as disclos	ed elsewhere in this	s report.)
Restri Appra			t prepared under S stated intended us				of Work, as disclo	sed elsewhere in th	his repor
Comm	ents on S	Standard	s Rule 2-3						
-	to the best of my	-							
The reporte	d analyses, opini	ons, and conclus	t are true and correct ons are limited only b		sumptions and limit	ing conditions and	are my personal, imp	partial, and unbiased	professio
	inions, and concluerwise indicated. I		or prospective interes	st in the property	that is the subiect o	this report and no	personal interest wit	th respect to the parti	es involv
Jnless othe	erwise indicated, I	have performed	no services, as an ap			-	hat is the subject of t		
have no bi	•	o the property tha	t is the subject of this			•			
			ontingent upon develo ent is not contingent				value or direction in va	alue that favors the c	ause of t
ient, the am	nount of the value	opinion, the attai	iment of a stipulated i	result, or the occ	urrence of a subsequ	ient event directly i	elated to the intended	use of this appraisal	
	s, opinions, and (t at the time this r		-	eport has been p	repared, in conform	ty with the Uniform	Standards of Profess	sional Appraisal Pract	tice that
Jnless othe	erwise indicated,	have made a pe	sonal inspection of th				fination (if these one of		-f h
			aisal assistance is sta			s) signing this cert	ification (if there are e	exceptions, the name	of each
					. ,				
leasor	nable Exp		NE (USPAP	defines Exposu	re Time as the est	mated length of t	me that the property	v interect heina	
	- hould have been	offorad on the r	arkat prior to the b			o at market value			
ppraised w				ypothetical cons	summation of a sa		on the effective dat	e of the appraisal.)	
ppraised w			narket prior to the hy me for the subjec	ypothetical cons	summation of a sa		on the effective dat		
ppraised w				ypothetical cons	summation of a sa		on the effective dat	e of the appraisal.)	
ppraised w				ypothetical cons	summation of a sa		on the effective dat	e of the appraisal.)	
ppraised w				ypothetical cons	summation of a sa		on the effective dat	e of the appraisal.)	
opraised w ly Opinio	n of Reasonab	le Exposure Ti	me for the subjec	ypothetical cons t property at t	summation of a sa he market value		on the effective dat	e of the appraisal.)	
bpraised w ly Opinio Comm	n of Reasonab	le Exposure Ti		ypothetical cons t property at t rt Identii	summation of a sa he market value fication	stated in this re	on the effective dat port is:	e of the appraisal.)	
bpraised w ly Opinio	n of Reasonab	le Exposure Ti	me for the subjec	ypothetical cons t property at t rt Identii	summation of a sa he market value fication	stated in this re	on the effective dat port is:	e of the appraisal.)	
bpraised w ly Opinio	n of Reasonab	le Exposure Ti	me for the subjec	ypothetical cons t property at t rt Identii	summation of a sa he market value fication	stated in this re	on the effective dat port is:	e of the appraisal.)	
bpraised w ly Opinio	n of Reasonab	le Exposure Ti	me for the subjec	ypothetical cons t property at t rt Identii	summation of a sa he market value fication	stated in this re	on the effective dat port is:	e of the appraisal.)	
bpraised w ly Opinio	n of Reasonab	le Exposure Ti	me for the subjec	ypothetical cons t property at t rt Identii	summation of a sa he market value fication	stated in this re	on the effective dat port is:	e of the appraisal.)	
ppraised w y Opinio	n of Reasonab	le Exposure Ti	me for the subjec	ypothetical cons t property at t rt Identii	summation of a sa he market value fication	stated in this re	on the effective dat port is:	e of the appraisal.)	
ppraised w y Opinio	n of Reasonab	le Exposure Ti	me for the subjec	ypothetical cons t property at t rt Identii	summation of a sa he market value fication	stated in this re	on the effective dat port is:	e of the appraisal.)	
ppraised w y Opinio	n of Reasonab	le Exposure Ti	me for the subjec	ypothetical cons t property at t rt Identii	summation of a sa he market value fication	stated in this re	on the effective dat port is:	e of the appraisal.)	
ppraised w y Opinio	n of Reasonab	le Exposure Ti	me for the subjec	ypothetical cons t property at t rt Identii	summation of a sa he market value fication	stated in this re	on the effective dat port is:	e of the appraisal.)	
ppraised w y Opinio	n of Reasonab	le Exposure Ti	me for the subjec	ypothetical cons t property at t rt Identii	summation of a sa he market value fication	stated in this re	on the effective dat port is:	e of the appraisal.)	
ppraised w y Opinio	n of Reasonab	le Exposure Ti	me for the subjec	ypothetical cons t property at t rt Identii	summation of a sa he market value fication	stated in this re	on the effective dat port is:	e of the appraisal.)	
opraised w Ny Opinio Comm	n of Reasonab	le Exposure Ti	me for the subjec	ypothetical cons t property at t rt Identii	summation of a sa he market value fication	stated in this re	on the effective dat port is:	e of the appraisal.)	
bpraised w ly Opinio Comm	n of Reasonab	le Exposure Ti	me for the subjec	ypothetical cons t property at t rt Identii	summation of a sa he market value fication	stated in this re	on the effective dat port is:	e of the appraisal.)	
ppraised w ly Opinion	n of Reasonab ents on <i>I</i> USPAP-rela	le Exposure Ti	me for the subjec	ypothetical cons t property at t rt Identii	summation of a sa he market value fication state mandate	d requirement	on the effective dat port is: S:	e of the appraisal.) 4-6 months	
ppraised w Ay Opinion	n of Reasonab ents on <i>I</i> USPAP-rela	le Exposure Ti	me for the subjec	ypothetical cons t property at t rt Identii	summation of a sa he market value fication state mandate	d requirement	on the effective dat port is:	e of the appraisal.) 4-6 months	
Appraised with My Opinion	n of Reasonab ents on <i>I</i> USPAP-rela	le Exposure Ti	me for the subjec	ypothetical cons t property at t rt Identii	summation of a sa he market value fication state mandate	d requirement	on the effective dat port is: S:	e of the appraisal.) 4-6 months	
Appraised with a second	n of Reasonab ents on <i>I</i> USPAP-rela	le Exposure Ti	and Repo quiring disclosi	ypothetical cons t property at t rt Identii	summation of a sa he market value fication state mandate	d requirement	on the effective dat port is: S:	applicable):	
Appraised w My Opinion Comme Note any Note any	ents on A USPAP-rela	Appraisal ted issues re	and Repo quiring disclosi	ypothetical cons t property at t rt Identii	summation of a sa he market value fication state mandate	d requirement	on the effective dat port is: ts: APPRAISER (if	applicable):	
Appraised w My Opinion Comme Note any Note any Note any Note any	ents on A USPAP-rela	Appraisal ted issues re	and Repo quiring disclosi	ypothetical cons t property at t rt Identii	summation of a sa he market value fication state mandate state mandate superv Superv Signature: Name:	d requirement	on the effective dat port is: ts: APPRAISER (if	applicable):	
Appraised w My Opinion Comme Note any Note any Signature: Signature: Signature: Signature: Bob	ents on A USPAP-rela	Appraisal ted issues re	and Repo quiring disclosi	ypothetical cons t property at t rt Identii	summation of a sa he market value fication state mandate state mandate	d requirement d requirement stated in this re d requirement blackstart	on the effective dat port is: ts: APPRAISER (if	applicable):	
Appraised w My Opinion Comme Note any Note any Note any N	ents on A USPAP-rela	Appraisal ted issues re sociates 47	and Repo quiring disclosi	ypothetical cons t property at the rt Identii ure and any	summation of a sa he market value	d requirement d requirement stated in this re d requirement d requiremen	on the effective dat port is: ts: APPRAISER (if	e of the appraisal.) 4-6 months 4-6 months applicable):	
Appraised w My Opinion Comme Note any Note any Signature: Name: Bot Bot State Certifica State Certifica State Certifica State Certifica State Certifica State Certifica	ents on A USPAP-rela	Appraisal ted issues re sociates 47 e of Certification o 08/20/2020	and Repo quiring disclose	ypothetical cons t property at the rt Identii ure and any	summation of a sa he market value	d requirement d requirement stated in this re d requirement d requiremen	on the effective dat port is: IS: APPRAISER (if	e of the appraisal.) 4-6 months 4-6 months applicable):	
Appraised w My Opinion Comme Note any Note any Signature: Name: Bot Bot State Certifica State Certifica State Certifica State Certifica State Certifica State Certifica	ents on A USPAP-rela	Appraisal ted issues re sociates 47 e of Certification o 08/20/2020 August 17, 202	and Repo quiring disclose	prothetical const t property at the second s	summation of a sa he market value	d requirement d	on the effective dat port is: IS: APPRAISER (if APPRAISER (if	e of the appraisal.) 4-6 months 4-6 months applicable comparison c	xterior-Or

Form ID14E - "TOTAL" appraisal software by a la mode, inc. - 1-800-ALAMODE

Date of Inspection (if applicable): August 17, 2020

Inspection of Subject: None Interior and Exterior Exterior-Only Date of Inspection (if applicable):

PRIVACY NOTICE

Pursuant to the Gramm-Leach-Bliley Act of 1999, effective July 1, 2001, Appraisers, along with all providers of personal financial services are now required by federal law to inform their clients of the policies of the firm with regard to the privacy of client nonpublic personal information. As professionals, we understand that your privacy is very important to you and are pleased to provide you with this information.

Types of Nonpublic Personal Information We Collect

In the course of performing appraisals, we may collect what is known as "nonpublic personal information" about you. This information is used to facilitate the services that we provide to you and may include the information provided to us by you directly or received by us from others with your authorization.

Parties to Whom We Disclose Information

We do not disclose any nonpublic personal information obtained in the course of our engagement with our clients to nonaffiliated third parties, except as necessary or as required by law. By way of example, a necessary disclosure would be to our employees, and in certain situations, to unrelated third party consultants who need to know that information to assist us in providing appraisal services to you. All of our employees and any third party consultants we employ are informed that any information they see as part of an appraisal assignment is to be maintained in strict confidence within the firm.

A disclosure required by law would be a disclosure by us that is ordered by a court of competent jurisdiction with regard to a legal action to which you are a party.

Confidentiality and Security

We will retain records relating to professional services that we have provided to you for a reasonable time so that we are better able to assist you with your needs. In order to protect your nonpublic personal information from unauthorized access by third parties, we maintain physical, electronic and procedural safeguards that comply with our professional standards to insure the security and integrity of your information.

Please feel free to call us an any time if you have any questions about the confidentiality of the information that you provide to us.

Form PRV_LG - "TOTAL" appraisal software by a la mode, inc. - 1-800-ALAMODE

File No.

QUALIFICATIONS OF BOB L. GIBSON

POSITION:	Real Estate Appraiser/Consultant • 420 W. Jefferson, Jonesboro, AR, 72401 • Telephone: (870) 932-5206
PROFESSIONAL	
	Chief Appraiser for Home Federal Savings. 1965 to 1975, Fee Appraiser for area financial and real estate concerns, 190 to 1980
	President of H.S.C. Service Corporation. Developed three (3) Subdivisions, constructed single-family homes, one hote and numerous condominiums from 1975 to 1990
EDUCATION:	B.S. Degree in Business Administration and Minor in Economics from Arkansas State University in 1965 Graduate of School of Savings & Loans at University of Indiana, Bloomington, Indiana, 1979 to 1982 U.S. League of Savings Associations Appraised Study Course, 1965 Principles of Real Estate Appraising-1968 Audit, Arkansas State University
	National Association of Independent Fee Appraisers, Principles of Residential Real Estate, 1990 NAIF Income Property Appraising, 1990
	Marshall and Swifts Valuation Guides Seminar - Residential and Commercial Cost Approach, 1990 The Appraisal Institute - Real Estate Appraisal Methods, 1991
	Uniform Standards of Professional Appraisal Practice, 1991 Techniques of Income Property Appraising 1991
	Uniform Residential Appraisal Report Seminar, IFA, Jonesboro, AR 1993 FIRREA: Overview and Practical Application Seminar, IFA, Jonesboro, AR 1994
	 American Disabilities Act Seminar, I.F.A., Jonesboro, AR 1993 HUD Guidelines - Lender Selection of the Appraiser, I.F.A., Little Rock, AR 1994 - Member of Lender Appraiser Selection Roster, HUD, Little Rock, AR
	Appraiser Accountability & Legal Liabilities Seminar, Arkansas Appraisal Foundation, Little Rock, AR 1995 Standards of Professional Practice, I.F.A., Jonesboro, AR 1996
	HUD/FHA Appraiser Training, HUD/FHA, Hot Springs, AR 1996 Legal Journal, West Memphis, AR 1998
	Principles of Condemnation, San Antonio, TX 1999 Arkansas Appraisal Board Annual Meeting, Little Rock, AR 2000
	USPAP, Kelton Schools, Jonesboro, AR, 2000 USPAP Update, RCI, Jonesboro, AR 2003
	USPAP, Lincoln Graduate Center, San Antonio TX 2004 Fannie Mae Underwriting, NEA Mortgage Bankers, Jonesboro AR 2004
	Day with the Board, Little Rock AR 2004 Day with the Board, Little Rock AR 2005 Day with the Board, Little Rock AR 2006
	USPAP Update, RCI, Jonesboro, AR 2006 Effective Communications in Appraisal Practice, RCI, Jonesboro, AR 2006
	Day with the Board, Little Rock AR 2007 USPAP Update, RCI, Jonesboro, AR 2008
	Mortgage Fraud, RCI, Jonesboro AR 2008 Day with the Board, Little Rock AR 2008
	USPAP, RCI, Russellville AR 2009 Basic Income Capitalization, RCI, Russellville AR 2009
	Report Writing, RCI, Russellville, AR 2009 USPAP Update, RCI, Jonesboro AR 2010 USPAP Update, RCL Janashara AB 2012
	USPAP Update, RCI, Jonesboro AR 2012 Effective Communications in Appraisal Practice, RCI, Jonesboro AR 2012 Appraising FHA Today, McKissock.com, January 2012
	Construction Details and Trends, McKissock.com 2012 Land and Site Valuation, McKissock.com, January 2014
	Even Odder – More Oddball Appraisals, McKissock.com, January 2014 National USPAP (2014-15) 7-hour update, RCI, Jonesboro, AR 2014
	Valuation of Green Buildings, Background & Competency, RCI, Jonesboro, AR 2014 National USPAP (2016-17) 7-hour update, RCI, Jonesboro, AR 2016
	Appraisal of Owner-Occupied Commercial Properties, McKissock.com, March 2016 Expanding Professional Horizons, Undertaking New & Unusual Assignments, 7 hours, Jonesboro, AR 2016
	National USPAP (2018-19) 7-hour update, RCI, Jonesboro, AR 2018 Better Safe Than Sorry, RCI, 7 hours, Jonesboro, AR 2018 Appraisal of Self-Storage Facilities, McKissock.com, June 2018
	Appraisal of Sen-Storage Facilities, McKissock.com, June 2018 Appraisal of Fast Food Facilities, McKissock.com, March 2020 The Basics of Expert Witness for Commercial Appraisers, McKissock.com, March 2020
	Basic Hotel Appraising - Limited Service Hotels, McKissock.com, March 2020 National USPAP Update (2020-2021) 7-hours, Bryan S. Reynolds & Associates, April 17, 2020
PROFESSIONAL	MEMBERSHIP: Charter Member of National Society of Environmental Consultants Master Serier Americans (MSA). National Association of Master Americans
	Master Senior Appraisers (MSA), National Association of Master Appraisers
lektiftCaTIO	N AND DESIGNATION: State Certified Residential Appraiser #CG0247, December 28, 1991 State Certified General Appraiser #CG0247, January 6, 1992