

# City of Jonesboro City Council Staff Report – RZ 20-14 3707 S. Caraway Road

Municipal Center - 300 S. Church St.

For Consideration by the Council on September 15th, 2020

**REQUEST:** To consider a rezoning of one tract of land containing 16.77 acres more or less.

**PURPOSE:** A request to consider recommendation to Council for a rezoning from "R-1" Single

Family Residential to "C-3" General Commercial District.

**APPLICANTS** Joshua Moss, P.O. Box 16501, Jonesboro, AR 72403

**OWNER:** South Caraway Baptist Church, 3707 S. Caraway Rd, Jonesboro, AR 72404

**LOCATION:** 3707 S Caraway Road, Jonesboro, AR 72404

SITE

**DESCRIPTION:** Tract Size: Approx. 16.77 Acres

Street Frontage: 629.30 ft. - Caraway Road

**Topography:** Predominately flat

**Existing Development**: Church is on this property.

### **SURROUNDING CONDITIONS:**

ZONE	LAND USE
North	C-3 General Commercial District and R-1 Single Family District
South	C-3 General Commercial District
East	R-3 Multi Family High – C-3 General Commercial District
West	R-1 Single Family Residential and R-3 Multi Family High Density District

**HISTORY:** Land has had a church on it for over 15 years.

### **ZONING ANALYSIS:**

City Planning Staff has reviewed the proposed Zone Change and offers the following findings:

## **COMPREHENSIVE PLAN LAND USE MAP:**

The Current/Future Land Use Map recommends this location as High Intensity Growth Sector. A wider mix of land uses is appropriate in the **High Intensity Growth Sector**. From Multi-Family to fast food to Class A office space to outdoor display/highway oriented businesses like automotive dealerships, because they will be located in areas where sewer service is readily available and transportation facilities are equipped to handle the traffic. The proposed rezoning is consistent with the adopted Land Use Plan for the proposed zoning.

### HIGH INTENSITY GROWTH SECTORS - RECOMMENDED USE TYPES INCLUDE:

- Regional Shopping Centers
- Automotive Dealerships
- Outdoor Display Retail
- Fast Food Restaurants
- Multi-Family
- Service Stations
- Commercial and Office
- Call Centers
- Research and Development
- Medical
- Banks
- Big Box Commercial
- Hotel

**DENSITY:** Multi-Family 8 – 14 Dwelling Units Per Acre

Multi-Family should only be allowed on collector and above streets that have been improved or scheduled to be improved in the next construction cycle of city projects unless the developer is willing to build the roads to Master Street Plan standers that serve the development.

**HEIGHT:** 150 Feet

**TRAFFIC:** This will be located along arterial streets with high traffic volume.

## **EXAMPLES:**



The Sections Identified on the land use map as High Intensity consist primarily of areas where High Intensity Uses are already in place and strip development is common.



However, future strip development is discouraged, to be replaced by what the Urban Land Institute calls "pulsed nodes of development," that are areas of mixed-use residential and commercial development interspersed with stretches of low-intensity land uses or open space as shown below.

High Intensity Commercial Nodes may contain most of the land uses listed under High Intensity, but they are to be clustered in 40-200 acre developments or combinations of developments situated within a ½-1/3 mile radius of the intersection of arterial roadways. Use of high quality materials, good design, on-street parking, landscaping, and open spaces will be key features of developments contained in these nodes. Good connectivity for bicycle and pedestrian transportation will be featured, as well as appropriately placed bus stops.

# **Typical Land Uses:**

• Multi-family

• Attached single family residential

• Retail

• Medical and Professional, Banks

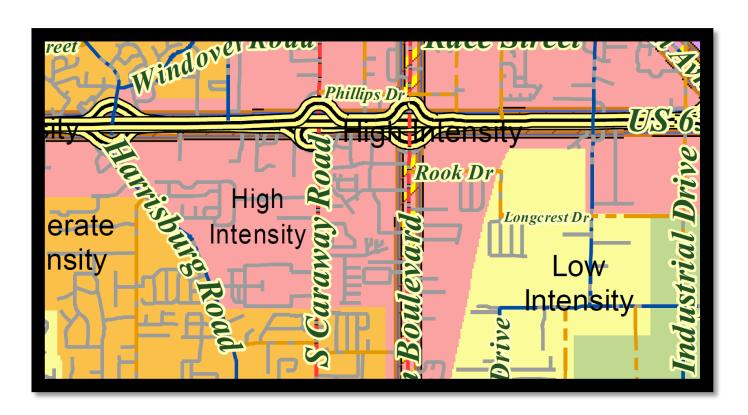
• Commercial, Office, and Service

• Hotel

**Density:** 6-14 units per acre for Multi-family

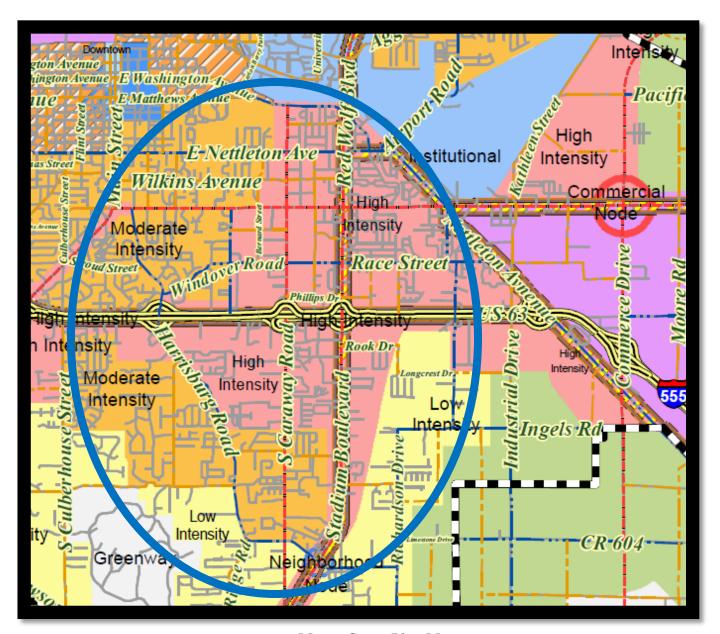
**Height:** 150 feet

**Traffic:** This will be located along arterial streets with a high traffic.



Land Use Plan

# **MASTER STREET PLAN/TRANSPORTATION**



Master Street Plan Map

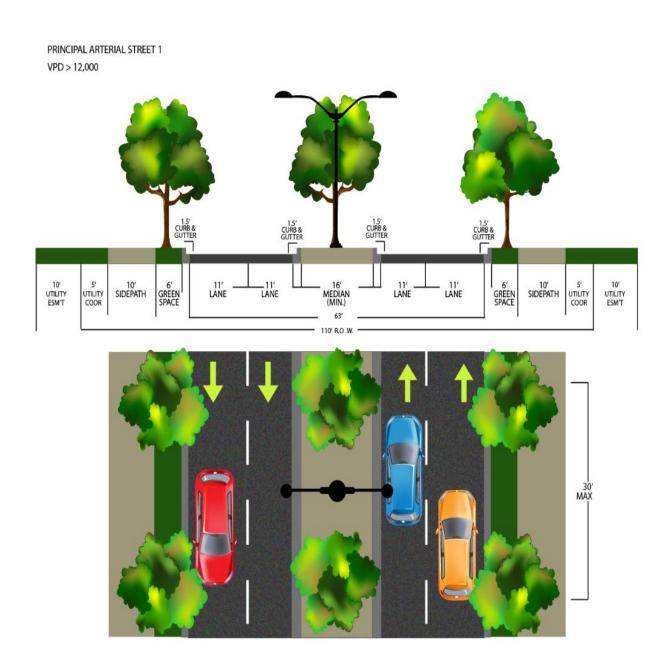
# **Master Street Plan/Transportation**

The subject property is served by Caraway Road. Caraway Road on the Master Street Plan is classified a Principal Arterial. Principal Arterials provide both long distance connections through the urban areas and to major traffic generators within the community. Roadways are designated principal arterials to imply the need to focus more on moving traffic rather than providing direct access to adjacent land.

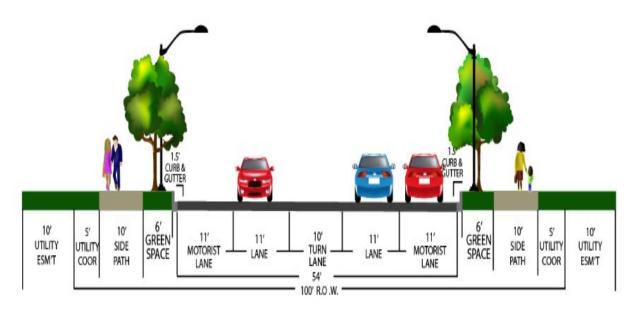
The primary function of a Principal Arterial is to serve through traffic and to connect major traffic generators or activity centers within an urbanized area. Since these roads are designed for through traffic and are generally located three or more miles apart, dedication of additional right-of-way is required to allow for future expansion to four through lanes plus left and right turn lanes. At intersections with Collector Streets or other Arterials (principal or minor), additional right-of-way may be required if the anticipated turning movements warrant extra lanes.

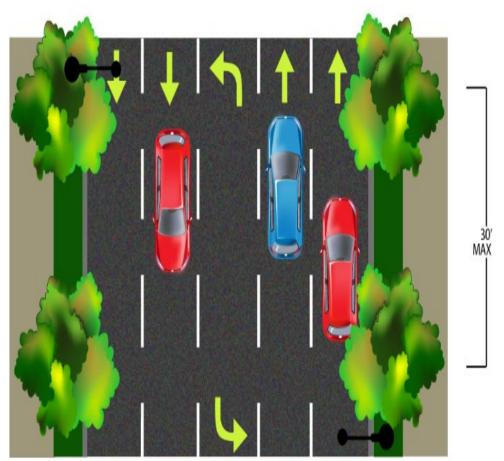
DESIGN: The standard Principal Arterial is to be used in all cases except where City Staff and the MAPC find that an unusual condition occurs. In such cases, the Other Principal Arterial Design Option provided in this section may be used. Cross-section selection shall be based on traffic impact analysis. Design in accordance with AASHTO policy on Geometric design of highways and streets (current edition).

Note: Where VPD is >12,000 and speed is ≥ 35 mph principal cross section should be utilized.

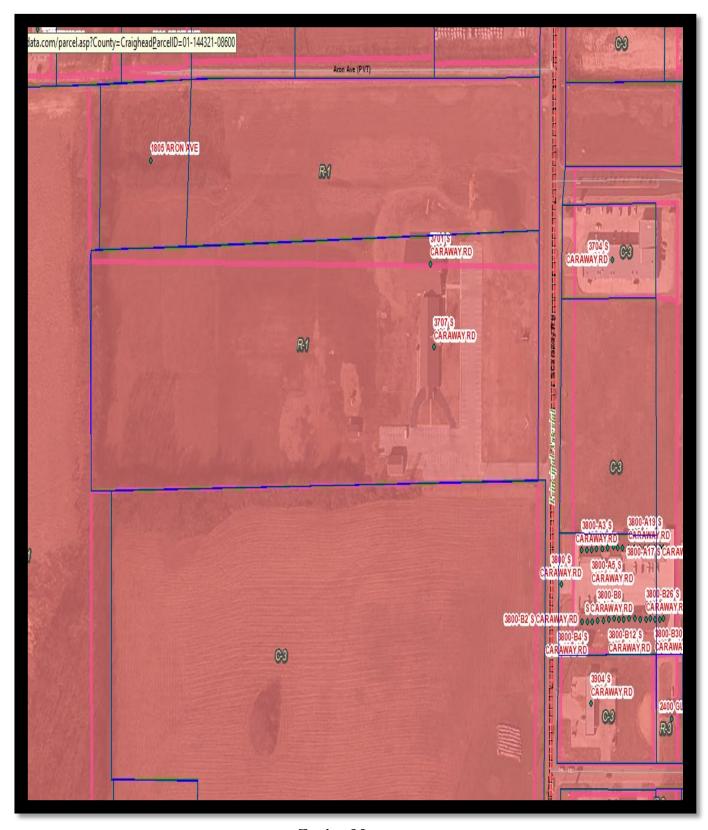


# PRINCIPAL ARTERIAL STREET 2 Existing Routes





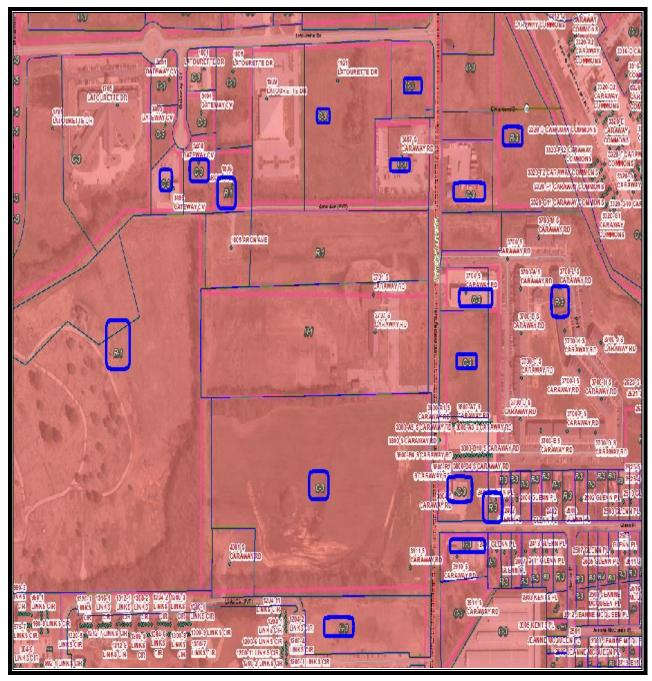
1



**Zoning Map** 

<u>Approval Criteria- Chapter 117 - Amendments:</u>
The criteria for approval of a rezoning are set out below. Not all of the criteria must be given equal consideration by the MAPC or City Council in reaching a decision. The criteria to be considered shall include, but not be limited to the following list on the next page.

Criteria	Explanations and Findings	Comply
(a) Consistency of the proposal with the Comprehensive Plan/Land Use Map	The proposed district rezoning is consistent with the Adopted Land Use Plan, which was categorized as a High Intensity Growth Sector.	Y/N
(b) Consistency of the proposal with the purpose of Chapter 117-Zoning.	The proposal will achieve consistency with the purpose of Chapter 117, with compliance of all District standards.	<b>V</b>
(c) Compatibility of the proposal with the zoning, uses and character of the surrounding area.	Compatibility is achieved with this rezoning considering there are C-3 General Commercial Zoning in this area.	<b>1</b>
(d) Suitability of the subject property for the uses to which it has been restricted without the proposed zoning map amendment;	Without the proposed zoning map amendment, this property will not develop as anything other than residential. It could continue as a church.	X
(e) Extent to which approval of the proposed rezoning will detrimentally affect nearby property including, but not limited to, any impact on property value, traffic, drainage, visual, odor, noise, light, vibration, hours of use/operation and any restriction to the normal and customary use of the affected property;	No detrimental or adverse impacts are predicted, if proper planning is implemented. C-3 Commercial is in this area. Map below has a few circled that is close, which includes R-1 Single Family, R-3 Multi Family, and C-3 General Commercial.	<b>√</b>
(f) Impact of the proposed development on community facilities and services, including those related to utilities, streets, drainage, parks, open space, fire, police, and emergency medical services	Minimal impact if rezoned due to the fact that businesses and residential currently exist in this area.	<b>*</b>



**Map of Zonings In Area** 

# **Staff Findings:**

# **Applicant's Purpose**

The proposed area is currently classified as an R-1 Single Family Residential District. The applicant wants to rezone the property to C-3 General Commercial District. The Buyer is wanting to put in a Daycare.

Rezoning this property is consistent with the *Jonesboro Comprehensive Plan* and the *Future Land Use Plan*. Rezoning makes sense considering there are already Commercial Businesses located in the area.

# <u>Chapter 117 of the City Code of Ordinances/Zoning defines C-3 General Commercial District as follows:</u>

Definition of C-3 General Commercial District - The purpose of this district is to provide appropriate locations for commercial and retail uses, which are convenient and serve the needs of the traveling public. The district also provides locations for limited amounts of merchandise, equipment and material being offered for retail sale that are more suitable for storage and display outside the confines of an enclosed structure. Appropriate locations for this district are along heavily traveled Arterial Street. Development of groupings of facilities shall be encouraged, as opposed to less desirable strip commercial.

# **Departmental/Agency Reviews:**

The following departments and agencies were contacted for review and comments. Note that this table will be updated at the hearing due to reporting information that will be updated in the coming days:

Department/Agency	Reports/ Comments	Status		
Engineering	No issues were reported			
Streets/Sanitation	No issues were reported			
Police	No issues were reported			
Fire Department	No issues were reported			
MPO	No issues were reported			
Jets	No issues were reported			
Utility Companies	No issues were reported	CWL		
Code Enforcement	No issues were reported			

\*

### 

Joshua Moss on behalf of South Caraway Baptist Church is requesting MAPC Approval for a Rezoning from "R-1" Single Family Residential District to "C-3" General Commercial District for 16.77 +/- acres of land located at 3707 S Caraway.

APPLICANT: Joshua Moss stated the church has a need to sell this property and relocate which they have been trying to do for some time. He stated they have found a buyer and currently have the property under contract as a childcare facility. Because the church will have no ownership in the childcare facility, they need to rezone it to C-3 General Commercial.

COMMISSION: Jerry Reece asked for public comment. He provided the phone number and email address. He then asked for commissioner comment. He then asked for staff comment.

STAFF: Ryan Robeson stated they have reviewed this and would recommend approval with the following conditions:

- 1. That the proposed site shall satisfy all requirements of the City Engineer, all requirements of the current Stormwater Drainage Design Manual, Flood Plain Regulations, and Traffic Access Management Policy regarding any new development.
- 2. A final site plan subject to all ordinance requirements shall be submitted, reviewed, and approved by the Planning Department, prior to any redevelopment of the property.
- 3. Any change of use shall be subject to Planning Department approval in the future.
- 4. A final site plan illustrating compliance with site requirements for parking, signage, landscaping, fencing, buffering, outdoor storage, dumpster enclosure, sidewalks etc. shall be submitted to the Planning Department prior to any redevelopment of this property.

COMMISSION: Paul Ford asked if there is a plan to add on additional square footage or simply to use the existing classrooms as daycare rooms.

APPLICANT: Joshua Moss stated there are no plans for additional development. He stated they have worked with the fire marshal locally and DHS to address concerns such as exit doors and things of that nature.

COMMISSION: Kevin Bailey asked if this were a favorable recommendation, would this come back to MAPC for the final usage plan.

STAFF: Tracy McGaha stated it would not.

**PUBLIC: No Comment.** 

### **COMMISSION ACTION:**

Mr. Kevin Bailey made a motion to approve Case: RZ: 20-14, as submitted, to the City Council with the stipulations that were read by the Planning Department:

- 1. That the proposed site shall satisfy all requirements of the City Engineer, all requirements of the current Stormwater Drainage Design Manual, Flood Plain Regulations, and Traffic Access Management Policy regarding any new development.
- 2. A final site plan subject to all ordinance requirements shall be submitted, reviewed, and approved by the Planning Department, prior to any redevelopment of the property.
- 3. Any change of use shall be subject to Planning Department approval in the future.
- 4. A final site plan illustrating compliance with site requirements for parking, signage, landscaping, fencing, buffering, outdoor storage, dumpster enclosure, sidewalks etc. shall be submitted to the Planning Department prior to any redevelopment of this property.

The MAPC find to rezone property from "R-1" Single Family Residential District to "C-3" General Commercial District for 16.77 +/- acres of land located at 3707 S Caraway Road. Motion was seconded by Mr. Paul Ford.

Roll Call Vote: 7-0, Aye's: Paul Ford; Mary Margaret Jackson; David Handwork; Kevin Bailey; Jimmy Cooper; Jim Little; and Dennis Zolper

<b>Absent:</b>	Lonnie l	Roberts									
*****	*****	*****	*****	*****	*****	*****	*****	*****	******	*****	****

## **Conclusion:**

The Planning Department Staff finds that the requested Zone Change submitted for subject parcel, should be evaluated based on the above observations and criteria of Case RZ 20-14 a request to rezone property from "R-1" Single Family Residential District to "C-3" General Commercial District; the following conditions are recommended:

- 1. That the proposed site shall satisfy all requirements of the City Engineer, all requirements of the current Stormwater Drainage Design Manual, Flood Plain Regulations, and Traffic Access Management Policy regarding any new development.
- 2. A final site plan subject to all ordinance requirements shall be submitted, reviewed, and approved by the Planning Department, prior to any redevelopment of the property.
- 3. Any change of use shall be subject to Planning Department approval in the future.
- 4. A final site plan illustrating compliance with site requirements for parking, signage, landscaping, fencing, buffering, outdoor storage, dumpster enclosure, sidewalks etc. shall be submitted to the Planning Department prior to any redevelopment of this property.

Respectfully Submitted for City Council Consideration, The Planning and Zoning Department

# Sample Motion:

I move that we place Case: RZ 20-14 on the floor for consideration of recommendation by MAPC to the City Council with the noted conditions, and we, the MAPC find that to rezone property from "R-1" Single Family Residential District to "C-3" General Commercial District will be compatible and suitable with the zoning, uses, and character of the surrounding area.





