

APPRAISAL OF REAL PROPERTY

LOCATED AT:

3714 Hill Dr See survey attached Jonesboro, AR 72401

FOR:

Craig Light 300 S Church St Jonesboro, AR 72401

AS OF:

07/31/2018

BY: Preston King Bob Gibson and Associates Inc. P O Box 3071 420 W Jefferson, Suite A Jonesboro, AR 72401

August 7, 2018

City of Jonesboro 300 S Church St Jonesboro, AR 72401

Re: Property: 3714 Hill Dr Jonesboro, AR 72401 Client: City of Jonesboro File No.:

Pursuant to your request, I have prepared an appraisal report of the property captioned in the "Summary of Salient Features" which follows. To the best of my knowledge, this report conforms to the current requirements prescribed by the Uniform Standards of Professional Appraisal Practice of the Appraisal Standards Board of the Appraisal Foundation (as required by the Financial Institutions Reform, Recovery and Enforcement Act (FIRREA)).

The accompanying report is based on a site inspection of improvements, investigation of the subject neighborhood area of influence, and review of sales, cost, and income data for similar properties. This appraisal has been made with particular attention paid to applicable value-influencing economic conditions and has been processed in accordance with nationally recognized appraisal guidelines.

The value conclusions stated herein are as of the effective date as stated in the body of the appraisal, and contingent upon the certification and limiting conditions attached. The person (s) signing this report have the knowledge and experience to complete this assignment competently. Please do not hesitate to contact me or any of my staff if we can be of additional service to you.

CERTIFIED ESIDENTIAL CR3948

SUMMARY OF SALIENT FEATURES

	Subject Address	3714 Hill Dr
	Legal Description	See survey attached
NO	City	Jonesboro
SUBJECT INFORMATION	County	Craighead
ECT INFO	State	AR
SUBJE	Zip Code	72401
	Census Tract	0005.02
	Map Reference	27860
RICE	Sale Price \$	s N/A
SALES PRICE	Date of Sale	N/A
NT	Client	City of Jonesboro
CLIENT	Owner	Shelby Glen Mitchell & Mary Kathryn Mitchell
	Size (Square Feet)	NA
S	Price per Square Foot	S NA
I OF IMPROVEMENTS	Location	Residential
IMPROV	Age	NA
TION OF	Condition	NA
DESCRIPTION	Total Rooms	NA
DE		
	Bedrooms	NA
	Bedrooms Baths	NA
SER		
APPRAISER	Baths	NA

LAND APPRAISAL REPORT

Borrower <u>City of Jo</u> Property Address <u>37</u>						File No.	
Property Address 27				Census Tract	<u>0005.02</u> Ma	p Reference 27860	
	14 Hill Dr					7 0 1 70404	
City Jonesboro	a aumour attachad	County <u>C</u>	Craighead	State <u>AR</u>	<u> </u>	Zip Code <u>72401</u>	
Legal Description <u>Se</u> Sale Price \$_N/A	Date of Sale	N/A Loan Tern	n N/A yrs.	Property Rights A	ppraised 🖂 Fee	Leasehold	De Minimis PU
Actual Real Estate Tax		Loan charges to be pa					
Lender/Client City of				s 300 S Church St,		72401	
Occupant Vacant La		er Preston King		ictions to Appraiser App			e of the of the
	hat is addressed in the				t for a public roa		
Location	Urban				waant Otability	Good	Avg. Fair Poor
Built Up Growth Rate	Vver 75% 🖂 Fully Dev. 🗌 Rapid	6	s Ond		yment Stability nience to Employme	nt 🗌	
Property Values	Increasing		=		nience to Employme		
Demand/Supply	Shortage	• =	=	-	nience to Schools		
Marketing Time	Under 3 I				acy of Public Transp	oortation	$\Box \boxtimes \Box$
Present Land Use	<u>70</u> % 1 Family <u>5</u> % 2-4 F	· ·	_% Condo <u>5</u> %		ational Facilities		
	% Industrial15% Vaca				acy of Utilities		
Change in Present Lan	d Use 🛛 Not Likely (*) From	- • • • •	o Iak		ty Compatibility tion from Detrimenta		
Predominant Occupan	<u> </u>	Tenant	5 % Va		and Fire Protection		
Single Family Price Ra	• —		dominant Value \$		al Appearance of Pro	perties	
Single Family Age	<u> 0</u> yrs.	to <u>50+</u> yrs. Predon	ninant Age	<u>25</u> yrs. Appea	I to Market		
	hose factors, favorable or un						
	ort Rd., to the East by primarily single family						
	of the subject is close						
Dimensions See su			=	<u>3,062</u> Sq. Ft.		Corner	Lot
Zoning classification				Present Improvement		o not conform to zonin	g regulations
Highest and best use		Other (specify)					
Public	Other (Describe)			Gently Sloping			
Elec. 🖂 - Gas 🖂		eet Access 🛛 Public face Asphalt		3,062 sf OR 0.070 Rectangular	acres		
Water 🖂		intenance X Public		Residential			
San. Sewer	Public			age_Appears Adequ	ate		
	derground Elect. & Tel.			e property located in a HL	JD Identified Specia	I Flood Hazard Area?	🔀 No 🗌 Yes
`	unfavorable including any appa		achments, or other a	dverse conditions):	No apparent ad	verse easements	or
encroachments n	oted during the physic	al inspection.					
The undersigned has re	cited three recent sales of p	properties most similar and r	proximate to subject	t and has considered thes	e in the market anal [,]	vsis. The description in	cludes a dollar
adjustment reflecting m	arket reaction to those items	of significant variation betw	veen the subject ar	d comparable properties. I	f a significant item i	in the comparable prop	erty is superior
	an the subject property, a mi		thus reducing the i	ndicated value of subject	if a significant item i		
ravorania man the cubi	act property a plue (+) adju	etment is made thus increa			in a orginitoant itoin i	in the comparable is in	ferior to or less
		ustment is made thus increa	asing the indicated	value of the subject.			
ITEM	SUBJECT PROPERTY	COMPARABL	asing the indicated			COMPARAE	
ITEM Address 3714 Hill I	SUBJECT PROPERTY		asing the indicated	value of the subject.			
ITEM Address 3714 Hill I	SUBJECT PROPERTY Dr	COMPARABL	asing the indicated	value of the subject.			
ITEM Address 3714 Hill I Jonesbord Proximity to Subject Sales Price	SUBJECT PROPERTY Dr Dr, AR 72401 \$ N//	COMPARABL See Addenda	asing the indicated E NO. 1 \$	value of the subject. COMPARABL	E NO. 2		8LE NO. 3
ITEM Address 3714 Hill I Jonesbord Proximity to Subject Sales Price Price	SUBJECT PROPERTY Dr b, AR 72401 \$ N// \$	COMPARABL See Addenda	asing the indicated E NO. 1	value of the subject. COMPARABL	E NO. 2		BLE NO. 3
ITEM Address 3714 Hill I Jonesbord Proximity to Subject Sales Price Price Data Source	SUBJECT PROPERTY Dr b, AR 72401 \$ N// \$ Inspection/Tax Rec	COMPARABL See Addenda	asing the indicated E NO. 1 \$ \$	value of the subject. COMPARABL	E NO. 2	COMPARAE	SLE NO. 3
ITEM Address 3714 Hill I Jonesbord Proximity to Subject Sales Price Price	SUBJECT PROPERTY Dr b, AR 72401 \$ N// \$ Inspection/Tax Rec DESCRIPTION	COMPARABL See Addenda	asing the indicated E NO. 1 \$	value of the subject. COMPARABL	E NO. 2		8LE NO. 3
ITEM Address 3714 Hill I Jonesbord Proximity to Subject Sales Price Price Data Source Date of Sale and	SUBJECT PROPERTY Dr b, AR 72401 \$ N// \$ Inspection/Tax Rec	COMPARABL See Addenda	asing the indicated E NO. 1 \$ \$	value of the subject. COMPARABL	E NO. 2	COMPARAE	SLE NO. 3
ITEM Address 3714 Hill I Jonesbord Proximity to Subject Sales Price Price Data Source Date of Sale and Time Adjustment	SUBJECT PROPERTY Dr Dr AR 72401 \$ N// \$ Inspection/Tax Rec DESCRIPTION N/A	COMPARABL See Addenda	asing the indicated E NO. 1 \$ \$	value of the subject. COMPARABL	E NO. 2	COMPARAE	SLE NO. 3
ITEM Address 3714 Hill I Jonesbord Proximity to Subject Sales Price Price Data Source Date of Sale and Time Adjustment Location	SUBJECT PROPERTY Or D, AR 72401 \$ N// \$ Inspection/Tax Rec DESCRIPTION N/A Residential	COMPARABL See Addenda	asing the indicated E NO. 1 \$ \$	value of the subject. COMPARABL	E NO. 2	COMPARAE	SLE NO. 3
ITEM Address 3714 Hill I Jonesbord Proximity to Subject Sales Price Price Data Source Date of Sale and Time Adjustment Location	SUBJECT PROPERTY Or D, AR 72401 \$ N// \$ Inspection/Tax Rec DESCRIPTION N/A Residential	COMPARABL See Addenda	asing the indicated E NO. 1 \$ \$	value of the subject. COMPARABL	E NO. 2	COMPARAE	SLE NO. 3
ITEM Address 3714 Hill I Jonesbord Proximity to Subject Sales Price Price Data Source Date of Sale and Time Adjustment Location	SUBJECT PROPERTY Or D, AR 72401 \$ N// \$ Inspection/Tax Rec DESCRIPTION N/A Residential	COMPARABL See Addenda	asing the indicated E NO. 1 \$ \$	value of the subject. COMPARABL	E NO. 2	COMPARAE	SLE NO. 3
ITEM Address 3714 Hill I Jonesbord Proximity to Subject Sales Price Data Source Data of Sale and Time Adjustment Location Site/View	SUBJECT PROPERTY Or D, AR 72401 \$ N// \$ Inspection/Tax Rec DESCRIPTION N/A Residential	COMPARABL See Addenda	asing the indicated E NO. 1 \$ \$	value of the subject. COMPARABL	E NO. 2	COMPARAE	SLE NO. 3
ITEM Address 3714 Hill I Jonesbord Proximity to Subject Sales Price Price Data Source Date of Sale and Time Adjustment Location	SUBJECT PROPERTY Dr Dr Dr AR 72401 \$ N// \$ Inspection/Tax Rec DESCRIPTION N/A Residential Residential	COMPARABL See Addenda	asing the indicated E NO. 1 \$ \$	value of the subject. COMPARABL	E NO. 2	COMPARAE	SLE NO. 3
ITEM Address 3714 Hill I Jonesbord Proximity to Subject Sales Price Data Source Date of Sale and Time Adjustment Location Site/View	SUBJECT PROPERTY Dr Dr Dr AR 72401 \$ N// \$ Inspection/Tax Rec DESCRIPTION N/A Residential Residential	COMPARABL See Addenda	asing the indicated E NO. 1 \$ \$	value of the subject. COMPARABL	E NO. 2	DESCRIPTION	SLE NO. 3
ITEM Address 3714 Hill I Jonesbord Proximity to Subject Sales Price Data Source Date of Sale and Time Adjustment Location Site/View Sales or Financing Concessions Net Adj. (Total) Indicated Value	SUBJECT PROPERTY Dr Dr Dr AR 72401 \$ N// \$ Inspection/Tax Rec DESCRIPTION N/A Residential Residential	COMPARABL See Addenda	asing the indicated E NO. 1 \$ \$ +(-)\$ Adjust \$ \$ \$	value of the subject.	E NO. 2		SLE NO. 3
ITEM Address 3714 Hill I Jonesbord Proximity to Subject Sales Price Data Source Date of Sale and Time Adjustment Location Site/View Sales or Financing Concessions Net Adj. (Total) Indicated Value of Subject	SUBJECT PROPERTY Dr Dr Dr AR 72401 \$ N// S Inspection/Tax Rec DESCRIPTION N/A Residential Residential N/A	COMPARABL See Addenda	asing the indicated E NO. 1 \$ \$ + (-)\$ Adjust	value of the subject. COMPARABL	E NO. 2	DESCRIPTION	SLE NO. 3
ITEM Address 3714 Hill I Jonesbord Proximity to Subject Sales Price Data Source Date of Sale and Time Adjustment Location Site/View Sales or Financing Concessions Net Adj. (Total) Indicated Value	SUBJECT PROPERTY Dr Dr Dr AR 72401 \$ N// S Inspection/Tax Rec DESCRIPTION N/A Residential Residential N/A	COMPARABL See Addenda	asing the indicated E NO. 1 \$ \$ +(-)\$ Adjust \$ \$ \$	value of the subject.	E NO. 2		SLE NO. 3
ITEM Address 3714 Hill I Jonesbord Proximity to Subject Sales Price Data Source Date of Sale and Time Adjustment Location Site/View Sales or Financing Concessions Net Adj. (Total) Indicated Value of Subject	SUBJECT PROPERTY Dr Dr Dr AR 72401 \$ N// S Inspection/Tax Rec DESCRIPTION N/A Residential Residential N/A	COMPARABL See Addenda	asing the indicated E NO. 1 \$ \$ +(-)\$ Adjust \$ \$ \$	value of the subject.	E NO. 2		SLE NO. 3
ITEM Address 3714 Hill I Jonesbord Proximity to Subject Sales Price Data Source Date of Sale and Time Adjustment Location Site/View Sales or Financing Concessions Net Adj. (Total) Indicated Value of Subject Comments on Market	SUBJECT PROPERTY Dr Dr Dr AR 72401 \$ N// S Inspection/Tax Rec DESCRIPTION N/A Residential Residential N/A	COMPARABL See Addenda	asing the indicated E NO. 1 \$ \$ +(-)\$ Adjust \$ \$ \$ \$ \$ \$ \$ \$ \$ \$ \$ \$ \$ \$ \$ \$ \$ \$	value of the subject.	E NO. 2	COMPARAE DESCRIPTION	SLE NO. 3
ITEM Address 3714 Hill I Jonesbord Proximity to Subject Sales Price Data Source Date of Sale and Time Adjustment Location Site/View Sales or Financing Concessions Net Adj. (Total) Indicated Value of Subject Comments on Market	SUBJECT PROPERTY Dr Dr Dr Dr Dr Dr Dr SUBJECT PROPERTY N/A S Inspection/Tax Rec DESCRIPTION N/A Residential Residential N/A Data: See Addenda	COMPARABL See Addenda	asing the indicated E NO. 1 \$ \$ +(-)\$ Adjust \$ \$ \$ \$ \$ \$ \$ \$ \$ \$ \$ \$ \$ \$ \$ \$ \$ \$	value of the subject.	E NO. 2	COMPARAE DESCRIPTION	SLE NO. 3
ITEM Address 3714 Hill I Jonesbord Proximity to Subject Sales Price Data Source Date of Sale and Time Adjustment Location Site/View Sales or Financing Concessions Net Adj. (Total) Indicated Value of Subject Comments on Market	SUBJECT PROPERTY Dr Dr Dr Dr Dr Dr Dr SUBJECT PROPERTY N/A S Inspection/Tax Rec DESCRIPTION N/A Residential Residential N/A Data: See Addenda	COMPARABL See Addenda	asing the indicated E NO. 1 \$ \$ +(-)\$ Adjust \$ \$ \$ \$ \$ \$ \$ \$ \$ \$ \$ \$ \$ \$ \$ \$ \$ \$	value of the subject.	E NO. 2	COMPARAE DESCRIPTION	SLE NO. 3
ITEM Address 3714 Hill I Jonesbord Proximity to Subject Sales Price Data Source Date of Sale and Time Adjustment Location Site/View Sales or Financing Concessions Net Adj. (Total) Indicated Value of Subject Comments on Market Comments and Condit	SUBJECT PROPERTY SUBJECT PROPERTY Dr D, AR 72401 \$ N// S Inspection/Tax Rec DESCRIPTION N/A Residential Residential N/A Data: See Addenda ions of Appraisal: See ac	COMPARABL See Addenda	asing the indicated E NO. 1 \$ \$ +(-)\$ Adjust \$ \$ \$ \$ \$ \$ \$ \$ \$ \$ \$ \$ \$ \$ \$ \$ \$ \$	value of the subject.	E NO. 2	COMPARAE DESCRIPTION	SLE NO. 3
ITEM Address 3714 Hill I Jonesbord Proximity to Subject Sales Price Data Source Date of Sale and Time Adjustment Location Site/View Sales or Financing Concessions Net Adj. (Total) Indicated Value of Subject Comments on Market	SUBJECT PROPERTY Dr Dr Dr Dr Dr Dr Dr SUBJECT PROPERTY N/A S Inspection/Tax Rec DESCRIPTION N/A Residential Residential N/A Data: See Addenda	COMPARABL See Addenda	asing the indicated E NO. 1 \$ \$ +(-)\$ Adjust \$ \$ \$ \$ \$ \$ \$ \$ \$ \$ \$ \$ \$ \$ \$ \$ \$ \$	value of the subject.	E NO. 2	COMPARAE DESCRIPTION	SLE NO. 3
ITEM Address 3714 Hill I Jonesbord Proximity to Subject Sales Price Data Source Date of Sale and Time Adjustment Location Site/View Sales or Financing Concessions Net Adj. (Total) Indicated Value of Subject Comments on Market Comments and Condit	SUBJECT PROPERTY SUBJECT PROPERTY Dr D, AR 72401 \$ N// S Inspection/Tax Rec DESCRIPTION N/A Residential Residential N/A Data: See Addenda ions of Appraisal: See ac	COMPARABL See Addenda	asing the indicated E NO. 1 \$ \$ +(-)\$ Adjust \$ \$ \$ \$ \$ \$ \$ \$ \$ \$ \$ \$ \$ \$ \$ \$ \$ \$	value of the subject.	E NO. 2	COMPARAE DESCRIPTION	SLE NO. 3
ITEM Address 3714 Hill I Jonesbord Proximity to Subject Sales Price Data Source Date of Sale and Time Adjustment Location Site/View Sales or Financing Concessions Net Adj. (Total) Indicated Value of Subject Comments and Condit Final Reconciliation:	SUBJECT PROPERTY SUBJECT PROPERTY Dr D, AR 72401 \$ N// S Inspection/Tax Rec DESCRIPTION N/A Residential Residential N/A Data: See Addenda ions of Appraisal: See ac	COMPARABL See Addenda	asing the indicated E NO. 1 \$ \$ + (-)\$ Adjust \$ \$ \$ \$ y of the subject	value of the subject.	E NO. 2	COMPARAE DESCRIPTION	SLE NO. 3
ITEM Address 3714 Hill I Jonesbord Proximity to Subject Sales Price Data Source Date of Sale and Time Adjustment Location Site/View Sales or Financing Concessions Net Adj. (Total) Indicated Value of Subject Comments and Condit Final Reconciliation: I Psimate The Material	SUBJECT PROPERTY SUBJECT PROPERTY Dr Dr AR 72401 \$ N// S Inspection/Tax Rec DESCRIPTION N/A Residential Residential Residential N/A Data: See Addenda ions of Appraisal: See ac See Addenda for Fin Rect VALUE, AS DEFINED Control of Control of Contr	COMPARABL See Addenda	asing the indicated E NO. 1 \$ \$ \$ \$ \$ y of the subject f of similar land	value of the subject.	E NO. 2	COMPARAE	<pre>BLE NO. 3 \$ \$ +(-)\$ Adjust \$ \$ \$ \$ \$ </pre>
ITEM Address 3714 Hill I Jonesbord Proximity to Subject Sales Price Data Source Data of Sale and Time Adjustment Location Site/View Sales or Financing Concessions Net Adj. (Total) Indicated Value of Subject Comments on Market Final Reconciliation: Final Reconciliation: I PSIMATE THE LICE The Market data that each contain	SUBJECT PROPERTY SUBJECT PROPERTY Dr Dr Dr AR 72401 \$ N// \$ Inspection/Tax Rec DESCRIPTION N/A Residential Residential Residential N/A Data: See Addenda ions of Appraisal: See ac See Addenda for Fin Recivalue, as befine b and a value was rece	COMPARABL See Addenda	asing the indicated E NO. 1 \$ \$ \$ \$ \$ y of the subject f of similar land	value of the subject.	E NO. 2	COMPARAE	SLE NO. 3 \$
ITEM Address 3714 Hill I Jonesbord Proximity to Subject Sales Price Data Source Date of Sale and Time Adjustment Location Site/View Sales or Financing Concessions Net Adj. (Total) Indicated Value of Subject Comments and Condit Final Reconciliation: I PstMATE THE The make data that each contain Prestor King	SUBJECT PROPERTY SUBJECT PROPERTY Dr Dr AR 72401 \$ N// S Inspection/Tax Rec DESCRIPTION N/A Residential Residential Residential N/A Data: See Addenda ions of Appraisal: See ac See Addenda for Fin Rec VALUE, AS DEFINED See Addenda for Fin Rec VALUE, AS DEFINED See Addenda for Fin Rec VALUE, AS DEFINED See Addenda for Fin	COMPARABL See Addenda A DESCRIPTION DESCRIPTION Image: See Addenda Image: See Addenda DESCRIPTION Image: See Addenda Im	asing the indicated E NO. 1 \$ \$ + (-)\$ Adjust Adjust	value of the subject.	E NO. 2	COMPARAE	SLE NO. 3 \$
ITEM Address 3714 Hill I Jonesbord Proximity to Subject Sales Price Data Source Data of Sale and Time Adjustment Location Site/View Sales or Financing Concessions Net Adj. (Total) Indicated Value of Subject Comments on Market Final Reconciliation: Final Reconciliation: I PSIMATE THE LICE The Market data that each contain	SUBJECT PROPERTY SUBJECT PROPERTY Dr Dr Dr AR 72401 \$ N// \$ Inspection/Tax Rec DESCRIPTION N/A Residential Residential Residential N/A Data: See Addenda ions of Appraisal: See ac See Addenda for Fin Recivalue, as befine b and a value was rece	COMPARABL See Addenda A DESCRIPTION DESCRIPTION Image: See Addenda Image: See Addenda DESCRIPTION Image: See Addenda Im	asing the indicated E NO. 1 \$ \$ \$ \$ \$ y of the subject f of similar land	value of the subject.	E NO. 2	COMPARAE	SLE NO. 3 \$

Bob Gibson Appraisal Service Form LND — "WinTOTAL" appraisal software by a la mode, inc. — 1-800-ALAMODE Page #4

		Supplemental Addendum	File	No.
Client	City of Jonesboro			
Property Address	3714 Hill Dr			
City	Jonesboro	County Craighead	State AR	Zip Code 72401
Owner				

Scope of Work:

This report has been prepared for the referenced client. The report has been developed to determine fair market value of the portion of the subject property that will be acquired by the client for purposes of expanding the public roadway. This report is made restricted to the intended use and no other use is identified. If this report is placed in the hands of anyone other than the client, the client shall make such third party aware of all the assumptions and limiting conditions of the assignment. The scope of this appraisal consisted of an observation of the portion of the subject site from public roadway. Pictures of the site and street were taken and can be found in this report. The MLS, local public records, as well as local comp services were researched for comparable sales in the neighborhood. Those used were deemed the best available. The comparable sales were compared to the subject and adjustments in value were made as deemed appropriate. An opinion of value was then rendered based on the data available. This report is an appraisal and not an environmental inspection.

I have not checked the land records for recorded easements & did not note any apparent adverse easements or encroachments. Any easements, encroachments, restrictions, covenants, etc uncovered through a title search, legal opinion, or property survey should be submitted to the appraiser for consideration. The appraiser reserves the right to analyze all such information and amend the appraised value, if necessary.

Digital Signature:

This appraisal report contains digital signatures that meet the requirements of Statement on Appraisal Standards No.8 (SMT-8). The software programs used to transfer the report electronically provide digital signature security features for the appraiser signing the report. The appraiser that has signed (affixed an electronic signature) to this report has ensured that the electronic signature(s) is protected and the appraiser has maintained control of the signature. Per SMT-8 of the Uniform Standards of Professional Appraisal Practice, electronically affixing a signature to a report carries the same level of authenticity and responsibility as an original ink signature on a paper copy report.

Digital Images:

Digitized images, such as photographs, maps, exhibits, etc., contained in this report, are unaltered from their original likeness. Digital images, however, may have been modified for formatting, brightness, or resolution. These modifications are made only to reduce file size or enhance readability and do not manipulate the original likeness.

*The taxes listed in the report is for the whole parcel or parcels as a whole.

Summary of Subject Property:

The subject property consists of only as part of Lot 3 of Loyd Subdivision. The subject property being appraised is a permanent easement that will be acquired by the city of Jonesboro for purposes of a right of way for expansion of Bowling Ln. to Hill Dr. The total size of the subject is surveyed to be 3,062 +/- square feet or 0.070 +/- acres. The shape of the subject property is relatively rectangular and along the far south side of the Lot 3. The subject property is gently sloped in topography.

LAND COMPARABLE SALES:

LAND SALE #1 Grantor/Grantee: Location: Date of Sale: Sales Price: Land Size: Price/SF: Source:	Tyrer/ Onstead 4501 Aggie Rd. Jonesboro, AR 72401 01/30/2017 \$500,000 21.73 +/- acres OR 946,559 +/- sf \$0.53 Parcel #01-144151-01100 / b/p JB2017R/001359
LAND SALE #2 Grantor/Grantee: Location: Date of Sale: Sales Price: Land Size: Price/SF: Source:	The Valda M. Jordan Trust/ RWT Land Development LLC 4300 Prospect Rd. Jonesboro, AR 72401 12/29/2016 \$422,516 16.88 +/- acres OR 735,293 +/- sf \$0.57 Parcel #01-144104-00100 / b/p JB2016R/020217
LAND SALE #3 Grantor/Grantee: Location: Date of Sale: Sales Price: Land Size: Price/SF: Source:	Simpkins/ Morris Real Estate Holdings LLC Paragould Rd. Jonesboro, AR 72401 02/14/2017 \$430,000 18.01 +/- acres OR 784,516 +/- sf \$0.55 Parcel #01-144104-00900 / b/p JB2017R/002214
LAND SALE #4 Grantor/Grantee: Location: Date of Sale: Sales Price: Land Size: Price/SF: Source:	Jordan/ Catt Lots 21 & 22 Loyd 2nd Subdivision 01/08/2018 \$30,000 58,464 +/- sf OR 1.34 +/- acres \$0.51 Parcel #'s 01-144103-05200, 01-144103-05300 / b/p 2018R/000871

Page #6

Eilo No

Supplemental Addendum

	Supplemental Addendum		File	110.	
Client City of Jonest	poro				
Property Address 3714 Hill Dr					
City Jonesboro	County Craighead	State	AR	Zip Code	72401
Owner					
LAND SALE #5					
Grantor/Grantee:	Cleamer/ Burch Homes LLC				
Location:	3906 Hill Dr. Jonesboro, AR 72401				
Date of Sale:	12/11/2014				
Sales Price:	\$12,000				
Land Size:	25,584 +/- sf OR 0.55 +/- acres				
Price/SF:	\$0.47				
Source:	Parcel # 01-144103-02000 / b/p JB2016R/005086				
LAND SALE #6					
Grantor/Grantee:	Valda M. Jordan Trust/ Priest & Strahan				
Location:	Prospect Rd. Jonesboro, AR 72401				
Date of Sale:	11/15/2016				
Sales Price:	\$13,398				
Land Size:	29,185 +/- sf OR 0.67 +/- acres				
Price/SF:	\$0.46				
Source:	Parcel # 01-144104-00110 / b/p JB2016R/019672				
LAND SALE #7					
Grantor/Grantee:	Dan Timmerman Jr. Family Trust/ Lambert				
Location:	University Dr. Jonesboro, AR 72401				
Date of Sale:	09/05/2017				
Sales Price:	\$18,500				
Land Size:	10,890 +/- sf OR 0.25 +/- acres				
Price/SF:	\$1.70				
Source:	Parcel # 01-144161-08000 / b/p 2017R/016536				
LAND SALE #8					
Grantor/Grantee:	Calkin/ Burch Homes LLC				
Location:	205 Lake Dr. Jonesboro, AR 72401				
Date of Sale:	05/15/2017				
Sales Price:	\$20,000				
Land Size:	18,135 +/- sf OR 0.42 +/- acres				
Price/SF:	\$1.10 Demonstration 0.5000/16/m 00047D/000440				
Source:	Parcel # 01-144152-05000/ b/p 2017R/008449				
LAND SALE #9					
Grantor/Grantee:	Brown/ Conatser				
Location:	Lot 1 Block B Meadow Lark Acres				
Date of Sale:	05/09/2014				
Sales Price:	\$20,000				
Land Size:	19,602 +/- sf OR 0.45 +/- acres				
Price/SF:	\$1.02 Parcel #'s 01-144152-15100 / b/p JB2014R/007103				
Source:					

Reconciliation:

Nine sales were selected for comparison with the subject property. All seven land sales are in the subject's immediate market area. The land sales chosen were all larger in size than the subject property, but these sales were selected for comparison to see a market price in the subject's market area of properties that share similar characteristics and amenities. Based on the sales selected and the research conducted, the average of the sales selected is \$0.77/sf. The median was determined to be \$0.55/sf. After analysis of the sales selected, my opinion of market price per acre of the subject's market area is \$0.75/ sf.

\$0.75/ square foot X 3,062 +/- square feet = \$2,296.50 ROUNDED \$2,300

DEFINITION OF MARKET VALUE: The most probable price which a property should bring in a competitive and open market under all conditions requisite to a fair sale, the buyer and seller, each acting prudently, knowledgeably and assuming the price is not affected by undue stimulus. Implicit in this definition is the consummation of a sale as of a specified date and the passing of title from seller to buyer under conditions whereby: (1) buyer and seller are typically motivated; (2) both parties are well informed or well advised, and each acting in what he considers his own best interest; (3) a reasonable time is allowed for exposure in the open market; (4) payment is made in terms of cash in U.S. dollars or in terms of financial arrangements comparable thereto; and (5) the price represents the normal consideration for the property sold unaffected by special or creative financing or sales concessions* granted by anyone associated with the sale.

* Adjustments to the comparables must be made for special or creative financing or sales concessions. No adjustments are necessary for those costs which are normally paid by sellers as a result of tradition or law in a market area; these costs are readily identifiable since the seller pays these costs in virtually all sales transactions. Special or creative financing adjustments can be made to the comparable property by comparisons to financing terms offered by a third party institutional lender that is not already involved in the property or transaction. Any adjustment should not be calculated on a mechanical dollar for dollar cost of the financing or concession but the dollar amount of any adjustment should approximate the market's reaction to the financing or concessions based on the appraiser's judgement.

STATEMENT OF LIMITING CONDITIONS AND APPRAISER'S CERTIFICATION

CONTINGENT AND LIMITING CONDITIONS: The appraiser's certification that appears in the appraisal report is subject to the following conditions:

1. The appraiser will not be responsible for matters of a legal nature that affect either the property being appraised or the title to it. The appraiser assumes that the title is good and marketable and, therefore, will not render any opinions about the title. The property is appraised on the basis of it being under responsible ownership.

2. The appraiser has provided a sketch in the appraisal report to show approximate dimensions of the improvements and the sketch is included only to assist the reader of the report in visualizing the property and understanding the appraiser's determination of its size.

3. The appraiser has examined the available flood maps that are provided by the Federal Emergency Management Agency (or other data sources) and has noted in the appraisal report whether the subject site is located in an identified Special Flood Hazard Area. Because the appraiser is not a surveyor, he or she makes no guarantees, express or implied, regarding this determination.

4. The appraiser will not give testimony or appear in court because he or she made an appraisal of the property in question, unless specific arrangements to do so have been made beforehand.

5. The appraiser has estimated the value of the land in the cost approach at its highest and best use and the improvements at their contributory value. These separate valuations of the land and improvements must not be used in conjunction with any other appraisal and are invalid if they are so used.

6. The appraiser has noted in the appraisal report any adverse conditions (such as, needed repairs, depreciation, the presence of hazardous wastes, toxic substances, etc.) observed during the inspection of the subject property or that he or she became aware of during the normal research involved in performing the appraisal. Unless otherwise stated in the appraisal report, the appraiser has no knowledge of any hidden or unapparent conditions of the property or adverse environmental conditions (including the presence of hazardous wastes, toxic substances, etc.) that would make the property more or less valuable, and has assumed that there are no such conditions and makes no guarantees or warranties, express or implied, regarding the condition of the property. The appraiser will not be responsible for any such conditions that do exist or for any engineering or testing that might be required to discover whether such conditions exist. Because the appraiser is not an expert in the field of environmental hazards, the appraisal report must not be considered as an environmental assessment of the property.

7. The appraiser obtained the information, estimates, and opinions that were expressed in the appraisal report from sources that he or she considers to be reliable and believes them to be true and correct. The appraiser does not assume responsibility for the accuracy of such items that were furnished by other parties.

8. The appraiser will not disclose the contents of the appraisal report except as provided for in the Uniform Standards of Professional Appraisal Practice.

9. The appraiser has based his or her appraisal report and valuation conclusion for an appraisal that is subject to satisfactory completion, repairs, or alterations on the assumption that completion of the improvements will be performed in a workmanlike manner.

10. The appraiser must provide his or her prior written consent before the lender/client specified in the appraisal report can distribute the appraisal report (including conclusions about the property value, the appraiser's identity and professional designations, and references to any professional appraisal organizations or the firm with which the appraiser is associated) to anyone other than the borrower; the mortgagee or its successors and assigns; the mortgage insurer; consultants; professional appraisal organizations; any state or federally approved financial institution; or any department, agency, or instrumentality of the United States or any state or the District of Columbia; except that the lender/client may distribute the property description section of the report only to data collection or reporting service(s) without having to obtain the appraiser's prior written consent. The appraiser's written consent and approval must also be obtained before the appraisal can be conveyed by anyone to the public through advertising, public relations, news, sales, or other media.

APPRAISER'S CERTIFICATION: The Appraiser certifies and agrees that:

1. I have researched the subject market area and have selected a minimum of three recent sales of properties most similar and proximate to the subject property for consideration in the sales comparison analysis and have made a dollar adjustment when appropriate to reflect the market reaction to those items of significant variation. If a significant item in a comparable property is superior to, or more favorable than, the subject property, I have made a negative adjustment to reduce the adjusted sales price of the comparable and, if a significant item in a comparable property is inferior to, or less favorable than the subject property, I have made a positive adjustment to increase the adjusted sales price of the comparable.

2. I have taken into consideration the factors that have an impact on value in my development of the estimate of market value in the appraisal report. I have not knowingly withheld any significant information from the appraisal report and I believe, to the best of my knowledge, that all statements and information in the appraisal report are true and correct.

3. I stated in the appraisal report only my own personal, unbiased, and professional analysis, opinions, and conclusions, which are subject only to the contingent and limiting conditions specified in this form.

4. I have no present or prospective interest in the property that is the subject to this report, and I have no present or prospective personal interest or bias with respect to the participants in the transaction. I did not base, either partially or completely, my analysis and/or the estimate of market value in the appraisal report on the race, color, religion, sex, handicap, familial status, or national origin of either the prospective owners or occupants of the subject property or of the present owners or occupants of the properties in the vicinity of the subject property.

5. I have no present or contemplated future interest in the subject property, and neither my current or future employment nor my compensation for performing this appraisal is contingent on the appraised value of the property.

6. I was not required to report a predetermined value or direction in value that favors the cause of the client or any related party, the amount of the value estimate, the attainment of a specific result, or the occurrence of a subsequent event in order to receive my compensation and/or employment for performing the appraisal. I did not base the appraisal report on a requested minimum valuation, a specific valuation, or the need to approve a specific mortgage loan.

7. I performed this appraisal in conformity with the Uniform Standards of Professional Appraisal Practice that were adopted and promulgated by the Appraisal Standards Board of The Appraisal Foundation and that were in place as of the effective date of this appraisal, with the exception of the departure provision of those Standards, which does not apply. I acknowledge that an estimate of a reasonable time for exposure in the open market is a condition in the definition of market value and the estimate I developed is consistent with the marketing time noted in the neighborhood section of this report, unless I have otherwise stated in the reconciliation section.

8. I have personally inspected the interior and exterior areas of the subject property and the exterior of all properties listed as comparables in the appraisal report. I further certify that I have noted any apparent or known adverse conditions in the subject improvements, on the subject site, or on any site within the immediate vicinity of the subject property of which I am aware and have made adjustments for these adverse conditions in my analysis of the property value to the extent that I had market evidence to support them. I have also commented about the effect of the adverse conditions on the marketability of the subject property.

9. I personally prepared all conclusions and opinions about the real estate that were set forth in the appraisal report. If I relied on significant professional assistance from any individual or individuals in the performance of the appraisal or the preparation of the appraisal report, I have named such individual(s) and disclosed the specific tasks performed by them in the reconciliation section of this appraisal report. I certify that any individual so named is qualified to perform the tasks. I have not authorized anyone to make a change to any item in the report; therefore, if an unauthorized change is made to the appraisal report, I will take no responsibility for it.

SUPERVISORY APPRAISER'S CERTIFICATION: If a supervisory appraiser signed the appraisal report, he or she certifies and agrees that: I directly supervise the appraiser who prepared the appraisal report, have reviewed the appraisal report, agree with the statements and conclusions of the appraiser, agree to be bound by the appraiser's certifications numbered 4 through 7 above, and am taking full responsibility for the appraisal and the appraisal report.

ADDRESS OF PROPERTY APPRAISED: <u>3714 Hill Dr. Jones</u>	sboro, AR 72401
	SUPERVISORY APPRAISER (only if required):
Signature: CERTIFIED	Signature:
Name: Preston King RESIDENTIAL	Name:
Date Signed: 08/07/2018	Date Signed:
State Certification #: CR3948	State Certification #:
or State License #:	or State License #:
State: AR	State:
Expiration Date of Certification or License: 06/30/2019	Expiration Date of Certification or License:
	Did Did Not Inspect Property

Page	# 9
1 ugo	" 0

	of Jonesboro		File N	Vo.
	Hill Dr sboro	County Craighead	State AR	Zip Code 72401
wner				
APPRAISAL	AND REPORT IDENT	FICATION		
This Report is <u>on</u>	e of the following types:			
🖂 Appraisal Rep	ort (A written report prepared une	der Standards Rule 2-2(a) , pursuant to	the Scope of Work, as disclose	ed elsewhere in this report.)
Restricted Appraisal Rep	(A written report prepared une ort restricted to the stated intende	der Standards Rule 2-2(b) , pursuant to ed use by the specified client or intended use	o the Scope of Work, as disclos er.)	ed elsewhere in this report,
	on Standards Rule 2- of my knowledge and belief:	-3		
— The statements of fa	ct contained in this report are true and c		anditions and are my serviced lines	adial and unbiased suffersional
analyses, opinions, and	conclusions.	only by the reported assumptions and limiting co		
— Unless otherwise ind	icated, I have performed no services, as	interest in the property that is the subject of this an appraiser or in any other capacity, regarding		
	eding acceptance of this assignment. espect to the property that is the subject	of this report or the parties involved with this as	signment.	
— My engagement in th	nis assignment was not contingent upon	n developing or reporting predetermined results.		alise that forces the second of the
client, the amount of the	e value opinion, the attainment of a stipu	tingent upon the development or reporting of a pr lated result, or the occurrence of a subsequent e	event directly related to the intended	l use of this appraisal.
— My analyses, opinion in effect at the time this		d this report has been prepared, in conformity wit	th the Uniform Standards of Profess	sional Appraisal Practice that were
— Unless otherwise ind	icated, I have made a personal inspectio	on of the property that is the subject of this report		
	licated, no one provided significant real p ificant real property appraisal assistance	property appraisal assistance to the person(s) sign is stated elsewhere in this report).	ning this certification (if there are e	ceptions, the name of each
1 0 0		. ,		
Reasonable	Exposure Time (US	SPAP defines Exposure Time as the estima	ited length of time that the prop	perty interest being
		to the hypothetical consummation of a sale		
My Upinion of Rea	sonable Exposure Time for the	e subject property at the market value	stated in this report is:	4-6 Months
	on Appraisal and Rep			
-	• •	closure and any state mandated re subject property within the last three ye	-	
The appraiser has	not conducted business on the	subject property within the last three ye	3815.	
APPRAISER-				
	Statute CERVICE	JUPERVIJU	RY or CO-APPRAISER (if	applicable):
(VA	STATE			
Signature:	RESIDENTIAL	Signature:		
Name: <u>Preston Kin</u> Certified Re		Name:		
State Certification #: _		State Certification	1 <i>#</i> :	
or State License #: State: AR Expirati	on Date of Certification or License: 06	Or State License	#:	
Date of Signature and R	eport: <u>08/07/2018</u>			
Effective Date of Apprais Inspection of Subject:	None Interior and Exterior	Exterior-Only Inspection of Sub		nd Exterior 🗌 Exterior-Only
	plicable): 07/31/2018	Date of Inspection		

Form ID14E — "WinTOTAL" appraisal software by a la mode, inc. — 1-800-ALAMODE

PRIVACY NOTICE

Pursuant to the Gramm-Leach-Bliley Act of 1999, effective July 1, 2001, Appraisers, along with all providers of personal financial services are now required by federal law to inform their clients of the policies of the firm with regard to the privacy of client nonpublic personal information. As professionals, we understand that your privacy is very important to you and are pleased to provide you with this information.

Types of Nonpublic Personal Information We Collect

In the course of performing appraisals, we may collect what is known as "nonpublic personal information" about you. This information is used to facilitate the services that we provide to you and may include the information provided to us by you directly or received by us from others with your authorization.

Parties to Whom We Disclose Information

We do not disclose any nonpublic personal information obtained in the course of our engagement with our clients to nonaffiliated third parties, except as necessary or as required by law. By way of example, a necessary disclosure would be to our employees, and in certain situations, to unrelated third party consultants who need to know that information to assist us in providing appraisal services to you. All of our employees and any third party consultants we employ are informed that any information they see as part of an appraisal assignment is to be maintained in strict confidence within the firm.

A disclosure required by law would be a disclosure by us that is ordered by a court of competent jurisdiction with regard to a legal action to which you are a party.

Confidentiality and Security

We will retain records relating to professional services that we have provided to you for a reasonable time so that we are better able to assist you with your needs. In order to protect your nonpublic personal information from unauthorized access by third parties, we maintain physical, electronic and procedural safeguards that comply with our professional standards to insure the security and integrity of your information.

Please feel free to call us an any time if you have any questions about the confidentiality of the information that you provide to us.

Form PRV_LG — "WinTOTAL" appraisal software by a la mode, inc. — 1-800-ALAMODE

Photograph Addendum

Client	City of Jonesboro				
Property Address	3714 Hill Dr				
City	Jonesboro	County Craighead	State AR	Zip Code 72401	
Owner	Shelby Glen Mitchell & M	Mary Kathryn Mitchell			





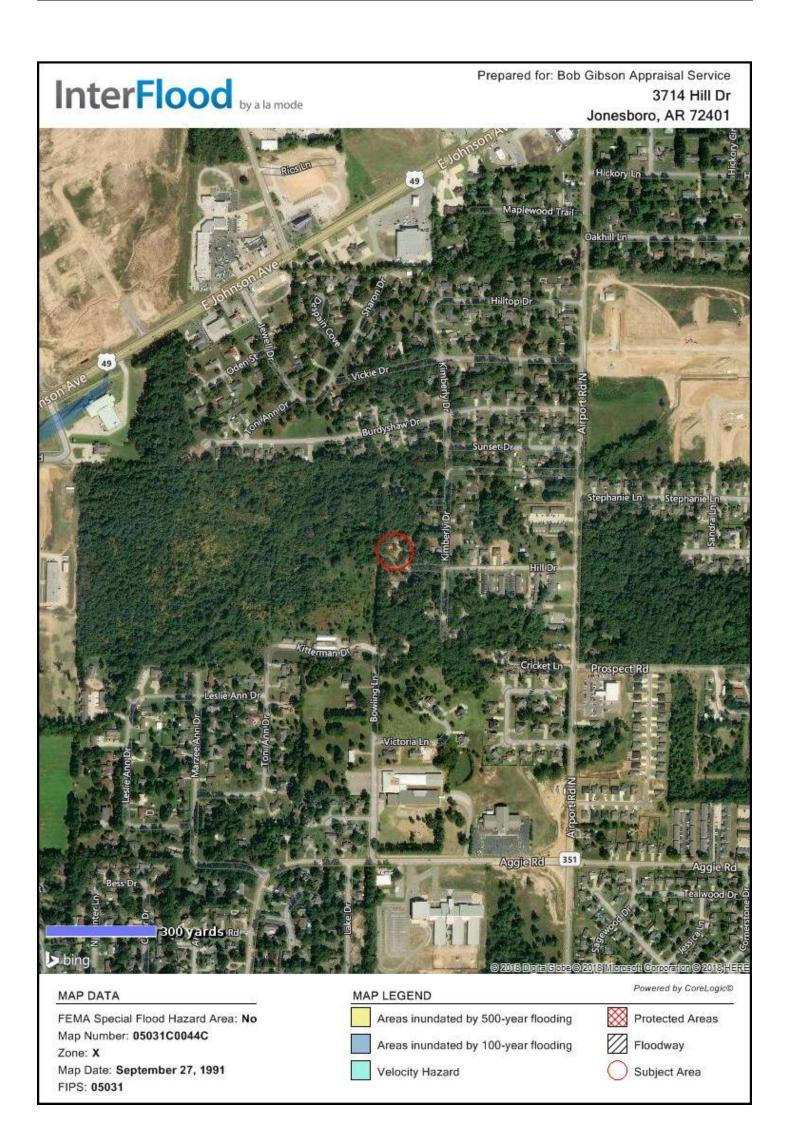
Comparable Sales Map

Client	City of Jonesboro				
Property Address	3714 Hill Dr				
City	Jonesboro	County Craighead	State AR	Zip Code 72401	
Owner	Shelby Glen Mitchell & Mary	y Kathryn Mitchell			



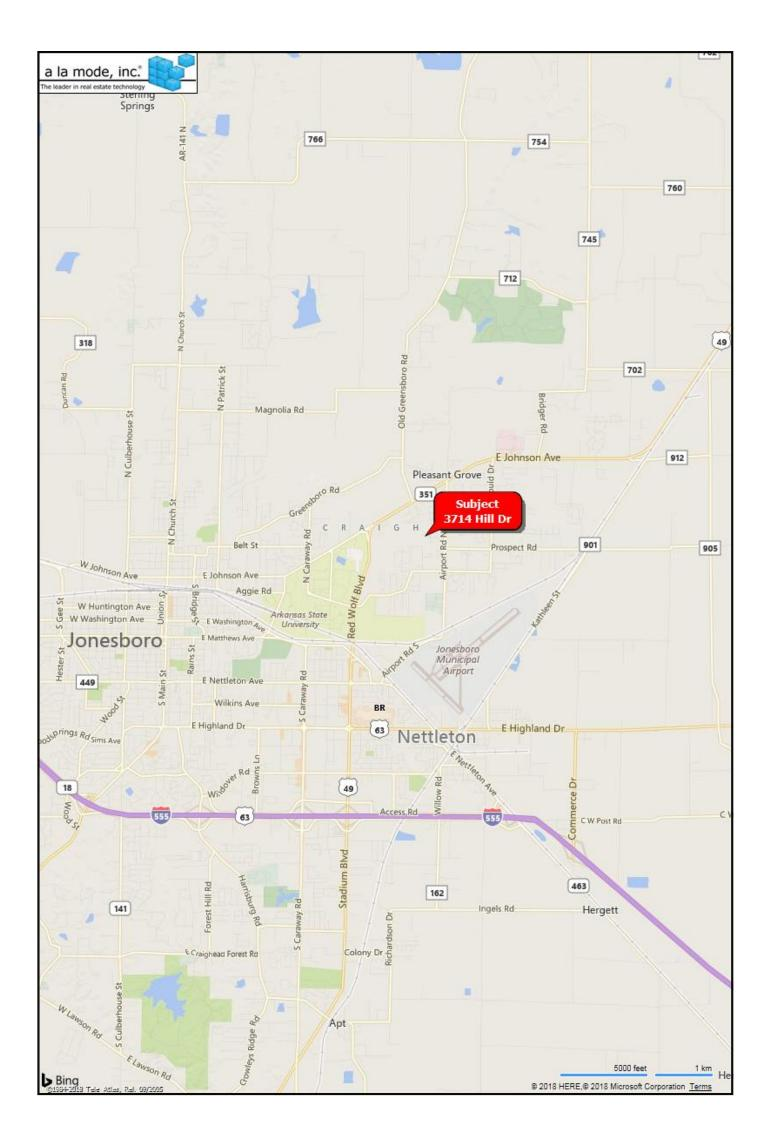
Flood Map

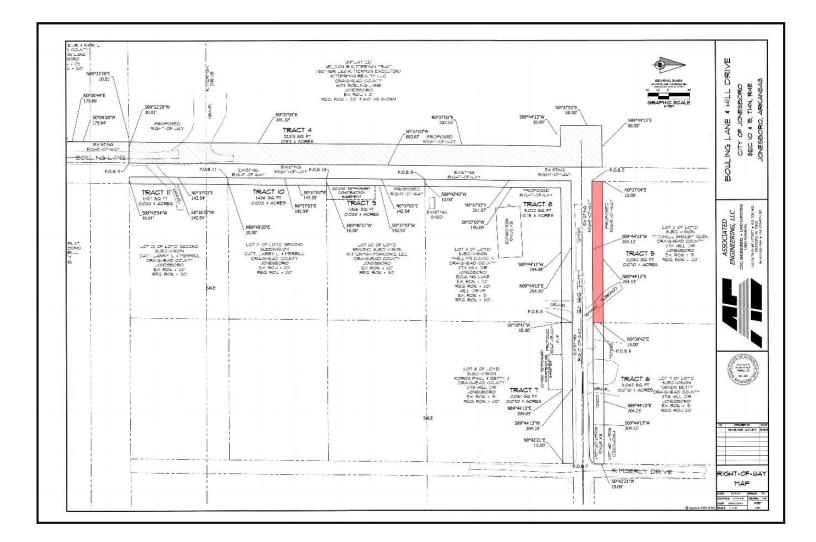
Client	City of Jonesboro				
Property Address	3714 Hill Dr				
City	Jonesboro	County Craighead	State AR	Zip Code 72401	
Owner	Shelby Glen Mitchell & Man	y Kathryn Mitchell			



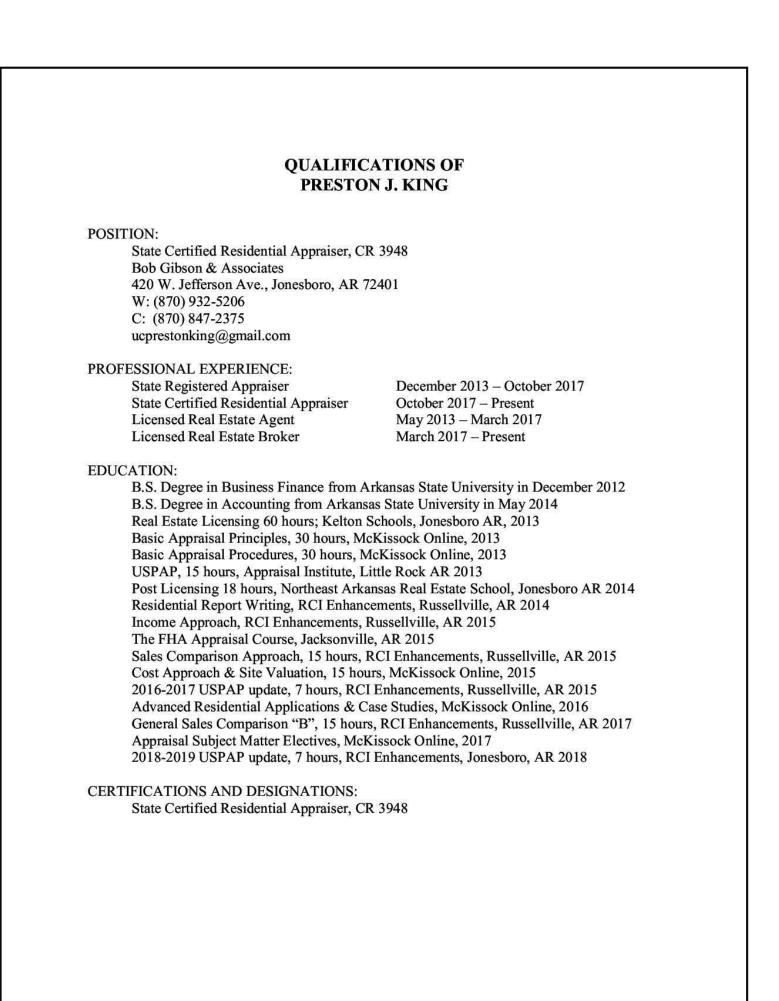
Location Map

Client	City of Jonesboro				
Property Address	3714 Hill Dr				
City	Jonesboro	County Craighead	State AR	Zip Code 72401	
Owner	Shelby Glen Mitchell & Ma	ry Kathryn Mitchell			





Survey



<section-header><section-header><section-header><section-header><section-header> Image: District of the distribution of the distributication of the distributication of the distributication of</section-header></section-header></section-header></section-header></section-header>		010202020202020202020202020202020202020
<section-header><section-header><section-header><section-header><section-header><section-header><section-header><section-header><section-header><text></text></section-header></section-header></section-header></section-header></section-header></section-header></section-header></section-header></section-header>		Chairman, AAL & CB
<section-header><section-header><section-header><section-header><section-header><section-header><section-header><section-header><section-header><section-header><section-header><text></text></section-header></section-header></section-header></section-header></section-header></section-header></section-header></section-header></section-header></section-header></section-header>		Barra Mille Certificate Number
<section-header><section-header><section-header><section-header><section-header><section-header><section-header><section-header><text><text><text><text></text></text></text></text></section-header></section-header></section-header></section-header></section-header></section-header></section-header></section-header>	on 7 2 200 7 - 600 4 4 4 6 5	回 10/5/2017 Date Issued CR-3948
<text><text><image/><text><text><text><text></text></text></text></text></text></text>		with all the requirements of Arkansas Code Annotated, Section § 17-14-101 et seq., and subsequently adopted "Rules and Regulations" and shall remain in force when properly supported by a current pocket identification card.
<text></text>		The Arkansas Appraiser Ligner
Apprased of the second	<u>, et et et et e</u>	On this data and the second se
APPRAISER LICENSING & CERTIFICATION BOARD	u의데데	Attest That
STATE OF ARKADISA	<u>हालले</u>	APPRAISER LICENSING & CERTIFICATION BOARD
STATE OF ARKANSA	민민민	
STATE OF ARKANSAS	<u>nelete</u>	SEAL
O LUCZZDE DE D	<u>Ielelele</u>	
	<u>Malajaj</u>	STATE OF ARKANSAS

